



For reservations call (435) 772-3700 or www.switchbackgrille.com



- Burgers Brats Rice Bowls
- Hot and Cold Sandwiches
- House-Smoked BBQ
- Full Bar

1149 Zion Park Blvd • 435-772-3700 Noon to lOpm Daily • switchbackgrille.com

# Welcome To Zion! From your friends at Zion Guide

# ZION GUIDE CONTENTS

Top Things To Do While In Zion	. 2
Safety, General, & Minimizing Impact Tips	. 3
Zion Area Events Calendar	
Zion Area Event Articles	
Zion Cayon Shuttle & Parking Info	
Zion Canyon Shuttle Map	
Springdale Utah Business & Services Map	
Guide to Utah's Liquor Laws	
Greater Southern Utah & Zion Area Map	
Southern Utah State & National Park Listing	
Zion Visitation and Temperature Graph	
Popular Zion Hikes	
Less-Traveled Zion Hikes	
Kanab Utah Business & Services Map	
Want more great info on Zion National Park area?	

Find much more now at www.ZionGuide.com!

Published by The Independent, St. George, Springdale, & Kanab, UT. 435-656-1555.

# Top Things To Do In Zion



#### Get some great hiking in

Zion National Park is known for its scenic landscape and unrivaled hikes. No matter your fitness level, there are hikes here for you. Please go to ZionGuide.com to see the details on many area hikes.

# Spend a day in Springdale

Springdale is unique to our national park system in that it is almost completely surrounded by Zion National Park. So when you're in Springdale, you're right in the middle of Zion Canyon.

#### Catch an event

Not only does Zion Brew Pub have live music every Saturday, the property also hosts a handful of events throughout the year, as do the Bit and Spur restaurant, Tanner Amphitheater, Bumbleberry Inn, Wildcat Willies, and several other locations.

# Try a guided tour

Jeep, helicopter, ATV, canyoneering, horseback riding, or mountain biking, guided tours are all available. Many of these tours take you outside Zion National Park boundaries and give you a unique perspective on Zion's canyons and plateaus from surrounding areas of southern Utah. Check out ZionGuide.com for listings and ads.

#### Visit the east side of Zion and spend a day in Kanab

The east side of Zion is generally less crowded, making hikes more accessible and private. These are some of the most enjoyable hikes in the canyon. You can spot wildlife you won't see elsewhere in the canyon. The city of Kanab, situated east of the canyon, is full of unique attractions, like the Little Hollywood Movie Museum and the Best Friends Animal Sanctuary.

# Take lots of pictures, leave only footprints

Be sure you've got extra charged batteries, smartphone cables, and memory cards so you can capture all the magic of Zion National Park. Additionally, there are numerous photo tour and guiding companies to assist you. Thank you for visiting the Zion National Park area.

# TOAQUIM'S Gifts and Gear

Zion T-shirts, Hats and Souvenirs Unique Gifts • Hiking Gear Jewelry • Kids Toys • Rocks Teva • Adidas • Hydroflask CamelBak • JanSport



**145 Zion Park Blvd. Springdale, UT** • (435) **772-2420** Adjacent to Cable Mountain Lodge in the Zion Canyon Village at the south entrance to Zion National Park.



25% discount for residents of Kane, Iron, and Washington Counties.
(subject to availability, weekdays only)



838 Zion Park Blvd. • Springdale, UT • 800 yards from Zion's south entrance 435-772-3233 • pioneerlodge.com



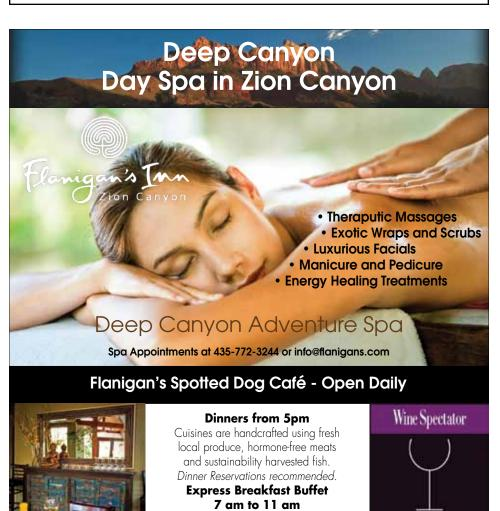








Visit us at 445 Zion Park Blvd, Springdale Utah • (435)772-0283 See our new website with full menu at WhiptailGrillZion.com



includes: fresh fruit, yogurt, muffins and

breakfast breads, cereals, hot oatmeal,

eggs, bacon, sausage, french toast,

biscuits and gravy. 435.772.0700

View Menus at: discoverZion.com/dining

**AWARD** 

OF

excellence

Since 2009

# Safety Tips For Zion

## **Emergencies**

For 24-hour emergency response, call 911 or (435) 772-3322. The Zion Canyon Medical Clinic is located in Springdale near the south entrance to the park. For hours, please call (435) 772-3226. Other medical clinics are located in Hurricane. The nearest hospitals are in St. George, Cedar City, and Kanab.



# Hydrate and use refillable water bottles

It is easy to get dehydrated while hiking and walking in the desert, so pack along extra water, and be sure to take rest and water breaks on long hikes. There are a number of places to refill your water bottles in Zion National Park including the visitors' center and Zion Lodge as well as a new hydration station at the Springdale bus stop in front of The Bumbleberry Inn and Zion Canyon Brew Pub.

# Be cautious near steep cliffs

Falls from cliffs on trails can result in death. Loose sand or pebbles on stone are very slippery. Be careful of edges when using cameras or binoculars. Never throw or roll rocks because there may be hikers below you. Stay on the trail. Stay back from cliff edges. Observe posted warnings. Please watch children.

# **Watch for Flash Floods**

All narrow canyons are potentially hazardous. Flash floods, often caused by storms miles away, are a real danger and can be life threatening. You are assuming a risk when entering a narrow canyon. Your safety is your responsibility.

# **General Tips For Zion**

## Park in Springdale and ride the shuttle

It's highly recommended that you park near one of the furthest shuttle stops from Zion Canyon's south entrance in Springdale to help minimize traffic congestion coming through Springdale, backing up from the south entrance. The shuttle stops are now numbered 1 through 9, with 9 being the final stop at Majestic View Lodge. You can almost certainly avoid traffic and assure your seat on a shuttle if you park near any of the 9 bus stops in Springdale



where there's free parking on the sides of State Route 9, in a handful of designated areas, and at your hotel if you're staying overnight. See our map in the center spread for full shuttle schedule, list of stops, and both free and paid parking areas.

# To avoid the crowds, go early or later in the day

Often during peak times, the park runs at capacity and has more people than the shuttle system and trails can comfortably accommodate. Consider getting up extra early or trekking out midday after the initial rush has flooded in. You'll still want to ride the shuttle.

# A note about pets

Leashed pets may be walked on the Pa'rus Trail. However, pets are not permitted on any other trails, on shuttles, in public buildings, or in the wilderness. Pets must be under physical control on a leash less than six feet long at all times. The interior temperature of a vehicle can quickly warm to dangerous levels. Avoid leaving animals in vehicles. Boarding kennels are available in Rockville, Kanab, Hurricane, St. George, and Cedar City.

# MeMe's

- Crepes
- Burgers
- Salads
- Beer & Wine



Open 7 Days ~ 7 am to 10 pm 975 Zion Park Blvd, Springdale UT **tripadvisor** MemesCafeZion.com



# NATIONAL PARK LODGE Legendary Hospitality by Xanterra Zion National Park Lodge is the only "IN THE PARK" Lodge **Lodging ~ Dining ~ Gifts Full Services Open Year Round** 435-772-7700 ~ Zionlodge.com

# Tips To Minimize Your Impact

# Pack it in, pack it out & use recycling bins

Each month, Zion National Park pays many thousands of dollars to haul away waste collected from garbage cans and recycling bins. Your experience and that of everyone who visits Zion Canyon can be improved by never littering and making sure you pick up any trash you see along the way. Recycling bins are placed strategically throughout Zion Park, and it is highly encouraged for everyone to use them.



# Please stay on the marked trails

Hiking off trails can lead to loss of vegetation, soil compaction, erosion, and unsightly scars on the landscape. Remember, if you bring it in, please pack it out.

#### Go before you go

It is always a good idea to use the restroom before you begin a hike since facilities are limited to select locations. If you do need to take care of your business, please pack it back out.

# Be respectful to the wildlife

Feeding, harming, or capturing wild animals is illegal and can cause injury or death to the animal. Animals can become aggressive beggars when fed.

## Please leave it how you found it

It is illegal to remove anything from Zion National Park, including flowers, rocks, or anything else that you might find. Do not write or carve on natural surfaces.

# Tips To Maximize Enjoyment

#### Go on a less crowded hike

The most visited 10 to 12 hikes in Zion National Park have a lot of competition. If you'd rather not feel like you're in the line at a theme park, consider seeking out a less traveled path. Check out our newest features, Popular Zion Hikes and Less-Traveled Zion Hikes.



## Consider coming back again in the low season

Starting in the fall, the number of visitors to Zion Canyon starts to dwindle, and by December it's significantly less than in the heat of the summer. It is simply a different experience to see Zion in the winter with the snow-capped monoliths. Most hikes are still accessible and are less crowded. You can also drive your car to the Temple of Sinawava parking lot. The shuttles stop running by November and don't start back until March.

# Check out Kolob Canyons and Kolob Terrace Road


With gorgeous open spaces and plenty of dirt roads to explore, Kolob Terrace Road is one of Zion's better kept secrets that you won't want to miss. As you travel along the road, you'll notice the air getting cooler as you gain elevation, and you'll find plenty of beautiful views worth stopping at for a quick photo op. The Kolob Terrace Road turnoff is in Virgin, so watch for signs. Additionally, the Kolob Canyons area offers unique views of Zion and is located in the northwest corner of Zion National Park. The Kolob Canyons section of Zion National Park is located at Exit 40 on Interstate 15, 40 miles north of Zion Canyon and 17 miles south of Cedar City.

Get more great tips, as well as hikes, maps, business listings & more at ZionGuide.com.



- Family owned
- Quiet w/amazing views
- Conveniently located near a shuttle stop,

grocery store & shopping



Bumbleberry Inn • Book today at www.bumbleberry.com 97 Bumbleberry Lane Springdale, UT 84767 • (435) 772-3224



Organic, Local and/or Natural Ingredients Western & Eastern Children's Menu 25% Dedicated Vegan Menu • 100% Wind Powered Business Celebrating our 16th Year!



198 Zion Park Blvd • Springdale at Zion National Park (435) 772-0510 • www.thaisapazion.com

# Zion Area Events Calendar

To get your event in our Free Calendar of Events log on to suindependent.com, click on "Calendar". Limit one free listing per day or date per organization.

# **YOUR FEATURED EVENT HERE!** CALL (435) 656-1555.

**Multi-Day Events** 

BAR G WRANGLERS AT REDSTONE **THEATER** Mondays-Saturdays, 8 p.m. Country/western show band. \$20. theredstonetheater.com. 29 W. Center St., Kanab.

**BEST FRIENDS ANIMAL SANCTUARY** TOUR 8 a.m.-5 p.m. Drive to the sanctuary and take a tour through the visitor center. Make reservations at (435) 644-2001 or visit bestfriends.org. Best Friends Animal Sanctuary, 5001 Angel Canyon Road, Kanab.

COWBOY DINNER AND SKIT 9 a.m. Join the Chuckwagon Cookout at Little Hollywood Museum for the buffet when they have tours scheduled. Walk-ins are welcome. Most seatings include an episode of the "How the West Was Lost" cowboy skit. \$16 for lunch and \$20 for dinner. 297 W. Center St., Kanab.

MOVIES AT CRESCENT MOON MOVIE **THEATER** Wednesdays-Saturdays at 7:30 p.m. and Saturdays at 1 p.m. Ticket prices start at \$6. Call (435) 644-2350 or visit crescentmoonkanab.com. 150 S 100 E, Kanab.

**STAR PARTY** A guided stargazing tour takes place in Dark Canyon Star Park every night. Learn something about the night sky and the universe. For reservations, text or call (435) 899-9092 or email kanabstars@gmail.com. N. Hwy. 89, Kanab.

# **Events by Day**

#### **TUESDAYS**

**OLD TIME FIDDLERS JAM SESSION** 7 p.m. Free. Parry's Lodge Old Barn Theater 89 E. Center St. Kanab.

#### **WEDNESDAYS**

WELCOME WAGGIN 5 p.m. Join one of Best Friends' founders to learn more about the organization, hear heartwarming stories, and discover secrets about the sanctuary. Best Friends Animal Sanctuary, 5001 Angel Canyon Rd., Kanab.

MUSIC AT THE TERRACE 7 p.m. Come out and enjoy live music every Wednesday on the stage behind the Office of Tourism Visitor Center. It is free to the public and a different performer each week. Office of Tourism Visitor Center, 78 S. 100 E., Kanab.

#### **FRIDAYS**

PAINT YOUR PET PARTY 5-7 p.m. For just \$20 per person, you're provided with an 11x14 canvas, paints, brushes, and artist instruction. No prior painting experience is needed. Don't have a pet? Thumb through one of the many Best Friends' magazines to find an animal of your liking or email a web image to vistorcenter@bestfriends.org and they'll print it out for you. Email jennifernagle@hotmail.com to sign up. Best Friends Animal Sanctuary, 5001 Angel Canyon Rd., Kanab.

LIVE MUSIC AT PEEKABOO WOOD FIRED KITCHEN 6:30 p.m. Free. 233 W. Center St., Kanab.

#### **SATURDAYS**

DJ THIS GUY DAVE AT BUCKSKIN TAVERN 9 p.m. Large dance floor with cheap cold drinks available. 2321 N. Highway 89a,

# **Events by Date**

Fri, April 6

HOLY REVOLVER AT PEEKABOO **KITCHEN** 7 p.m. Holy Revolver plays Amercicana and Alternative Rock and is based out of Salt Lake City. 233 W. Center St., Kanab.

# Sat, April 7

**CROSSROADS AT ZION CANYON BREW PUB** 6–9 p.m. Crossroads is a classic rock and country cover band hailing from southern

Utah. 95 Zion Park Blvd., Springdale. TREVOR GREEN AT BIT AND SPUR

SALOON 10 p.m. Spirited, deep, and thought provoking are just a few words to describe the artist known as Trevor Green. 21 and over. Bit and Spur Saloon, 1212 Zion Park Blvd., Springdale.

## Fri, April 13

JON STONE AT PEEKABOO KITCHEN

7 p.m. Free. Multi-instrumentalist Jon Stone from Louisiana plays acoustic folk on violin, mandolin and other strings. 233 W. Center St., Kanab.

# Sat, April 14

# SALA AT ZION CANYON BREW PUB

6-9 p.m. Free. Southern Utah native, Sala is Hall and Oats meets Mayer Hawthorne; contemporary and the best of the oldies. Think top 40 pop with a mix of golden era hits and you'll get an idea of what her band is bringing to the table. 95 Zion Park Blvd., Springdale.

# Sat, April 21



**CANYON EARTH** ZION **CELEBRATION** 1–7 p.m. Silent auction, food vendors, beer and wine garden, and live music. Free. jgwhancock@gmail.com or (435) 773-2485. 126 Lion Blvd., Springdale.

GOOD FRIENDS AT ZION CANYON BREW PUB 6-9 p.m. Free. A band that evolves when 4 friends, all of whom are in separate working bands - get a chance to get together and have fun. No set lists, no routine, just a good time. Covering classics from country to rock. 95 Zion Park Blvd., Springdale.

TOM BENNETT AT PEEKABOO KITCHEN 7 p.m. Free. Tom Bennett is a blues man from SLC. 233 W. Center St., Kanab.

# Wed, April 25

**BOOK DISCUSSION GROUP** 7 p.m. Washington County Library System, 126 Lion Blvd., Springdale.

# Fri, April 27

JOSH WARBURTON AT PEEKABOO **KITCHEN** 7 p.m. Free. Josh Warburton covers folk, blues, and rock with unique vocals and acoustic guitar. 233 W. Center St., Kanab.


INDIGENOUS AT BIT AND SPUR **SALOON** 10 p.m. Indigenous front man Mato Nanji dedicates his latest release Time Is Coming (on Blues Bureau International) to the indigenous youth and all young people on the indigenous reservations. 21 and over. Bit and Spur Saloon, 1212 Zion Park Blvd., Springdale.

# Sat, April 28

# MANY MILES AT ZION CANYON BREW

PUB 6-9 p.m. Based in southern Utah, in the St. George / Zion Canyon area, Many Miles's unique sound is best described as a blend of John Mayer, Amy Winehouse, Adele and Dave Matthews Band. 95 Zion Park Blvd.,

To get your event in our Free Calendar of Events log on to suindependent.com, click on "Calendar". Limit one free listing per day or date per organization.



Extensive Collection of Authentic Native American Art from the Southwest

Jewelry Pottery **Fetishes** Rugs (Navajo & Zapotec) Katsinam (Kachinas)

**Baskets** Sculpture **Dreamcatchers Paintings** Sandpainti



291 Zion Park Blvd. Springdale, Utah (435) 772-3353 • www.TribalArtsZion.com



**ZION NARROWS RENTALS** 

**CLIMBING, CANYONEERING,** RAPPELLING, HIKING, JEEP **TOURS, BIKING** 



435.772.3303 • 1458 ZION PK BLVD, SPRINGDALE UT

# TREVOR GREEN



spiritual fabric of our ancient ancestors. Surrounded by 5 guitars, 3 didgeridoos, percussion in-struments and decorated of symbolic ancestral nature, Green's stage appears to be a musical playground not for the faint of heart.



# INDIGENOUS

Mato Nanji (Ma-TOE NON-gee) dedicates his latest release Time is Coming (on Blues Bureau International) to the indigenous youth and all young people on the indigenous reservations.

# **CURTIS SALGAD**



ng soul, blues and R&B vocalist/ha riter Curtis Salgado is a one-of-a-kind talent whose music is as compelling as his story NPR calls him "a blues icon" with a "huge voice." Salgado earned a reputation for high-intensity performances and a repertoire inspired by his encyclopedic knowledge of soul, blues and R&B music

All shows are 10 pm • 21 and over with ID



# BIT AND SPUR SALOON

1212 ZION PARK BLVD. • (435) 772-3498 **BITANDSPUR.COM** FB.COM/BITANDSPURSALOON

# Zion Area News & Events

# BAR G WRANGLERS MOVE TO REDSTONE THEATER IN KANAB

**By Judy Eacker** 

Southern Utahn western band the Bar G Wranglers will be taking its live show to Kanab. They will perform at the Redstone Theater on Main Street Monday through Saturday nights. Opening night will be April 6, and their season will end Oct. 31.

"We started up about 20 years ago in southern Utah" says

Russ Eacker, the founder of the group. "During that time, we've had the good fortune to be able to perform for people from all around the world, visitors from approximately 150 countries, and we've made a lot of new friends. The highlight of our 20 years

was when we were asked to perform during the 2002 Winter Olympics at Thanksgiving Point. What an honor that was! We love the history of western music, and it's been our mission to keep its legend alive."

Eacker, a former member of the Bar J Wranglers in Jackson Hole, Wyoming, plays the upright bass, does the vocal arrangements, and is joined in the group by

the very talented Weil family: Seth on the fiddle, Cassy on rhythm guitar, and Aaron on lead guitar.

"Seth really wows the audience with his amazing talent on the fiddle," says Eacker. "Aaron is unbelievably fast on that guitar of his, and I really don't think there

> is a better female voice in the land than Cassy's!"

> The Bar G Wranglers' show will usually feature songs by the Sons of the Pioneers, Roy Rogers & Dale Evans, and such notable favorites as "Ghost Riders in the Sky," "Country Roads," "River of No Return," and

"Rawhide." Tight three-part harmonies, cowboy comedy, trick-roping, and some whip-cracking will give you an hour or so of family entertainment that will have you tapping your toes and leaving with a smile on your face.

Doors open at 7:30 p.m., and show time is 8. The cost is \$20. Reservations can be made online at theredstonetheater.com.

# **KOLOB CANYONS ROAD CLOSES** FOR CONSTRUCTION PROJECTS

Canyon District of Zion National Park will be restricted due to a construction project beginning May 1. The project involves reconstructing sections of the

road, repaying the entire road, and adding accessible parking, sidewalk, and toilet facilities. All of Kolob Canyon Road, the visitor center, and the parking lot off of Interstate 15 will be closed to all traffic during the seven-month project. The Taylor Creek Trail, the Timber Creek Overlook Trail, the Lee Pass Trailhead, and other

areas served via the Kolob Canyons Road will not be available to the public.

Overnight permitted hikes will be drop off/pick up only April 15-30. No vehicles or hiking will be permitted inside the closure beginning May 1. Construction engineers and park officials have determined that closing these areas during the project will be safest for visitors and workers and will

> expedite the work, so the area may open at the soonest possible date.

> Visitors will be able to access the La Verkin Creek Trail and hike to the Kolob Arch via the Hop Valley Trail. Visitors may access the Hop Valley Trailhead from the Kolob Terrace Road. Overnight trips require a permit. There are many surrounding state parks,

U.S. Forest Service, and public land scenic areas to consider as alternatives to Kolob Canyons during this closure.



# ZION CANYON EARTH DAY **CELEBRATION PROMOTES SOLAR** POWER IN SOUTHERN UTAH

The town of Springdale, in cooperation with Zion National Park, will celebrate the 14th annual Zion Canyon Earth Day April 21. This event draws over 1,000 participants in celebration of our beautiful

The festival continues to be a sustainability-focused community event

that promotes recycling, alternative energy, and up-cycled arts and crafts through vendors education booths.

celebration This focuses on how local action can create global change.

This free event including a silent auction, food vendors, and a beer

and wine garden — takes place on the Springdale Ball Field, located at 126 Lion Blvd., from 1 to 7 p.m.

Local bands will perform a variety of solar-powered including R&B, gospel, folk, bluegrass, and rock.

The Earth Day Committee believes that educational events like the Zion Canyon Earth Day celebration inform the public about the importance of sustainability, recycling, and alternative energy sources. Springdale is continuing its efforts to offset

the energy used in public facilities with solar power and currently has 96.4 kilowatts of solar capacity installed. Festivals like Earth Day and the Zion Canyon Music Festival have been instrumental in promoting solar power for the town and its residents. The town has been recognized as an EPA Green Power Community since 2008.

> This year, conjunction with Earth Day, the Rotary Club of Zion Canyon will host a statewide Rotary Conference. This promises to bring folks from all over

Come and be a part of this fun educational event for the whole family. Volunteers are needed.

Contact Julie Hancock at jgwhancock@

gmail.com or (435) 773-2485.

Zion Canyon Earth Day celebration music lineup


1 p.m.: East from West 2:15 p.m.: Ludo

3 p.m.: Z The Handpan Man

3:45 p.m.: Mason's Jar of Jam

5:30 p.m.: Full Tilt Boogie

# FINE ART PHOTOGRAPHY





www.davidjwest.com 435.772.3510

Amidst the grandeur of Zion National Park

# **BIT AND SPUR HOSTS INDIGENOUS**

and Spur April 27 at 10 p.m. Front man Mato Nanji was born and raised on the

Yankton Sioux Reservation in South Dakota. He grew up listening to blues musicians such as Jimi Hendrix. Stevie Ray Vaughan, and B.B. King.

Indigenous is the operative name

Blues band Indigenous will play at the Nanji's project, in which he is currently backed by The Plateros, a blues-rock power trio of cousins from The Navajo



Nation in Albuquerque comprising Levi Platero on guitar, Bronson Begay on bass, and Douglas Platero on drums. More information is available at indigenous rocks.com and bitandspur.com.



Come enjoy some delicious Chinese food in Zion!

# Where the Pavement Ends, the Fun Begins!



Coyote Buttes The Wave White Pocket

- 16 Different Daytours
- 4x4 Adventure
- Guided Photo Hikes
- No Crowds
- All Ages/Abilities
- . Child Rate 50%

Easy Slot Canyons Toroweap-GC Grand Staircase

435-644-5506 dreamlandtours.net

# Zion Canyon Shuttle & Parking Info

# **PARKING & SHUTTLE INFO**

There is parking throughout Springdale. As of early 2018 most of the parking alongside Zion Park Blvd/Mt Carmel Highway is extremely limited. It is recommended you park in Springdale and ride through town to the dropoff at the park entrance. By doing so you will avoid the bumper-to-bumper lines that often happen during peak days and times, and that can extend well into town. There is paid parking on Lion Blvd, behind Whiptail Grill, and also a lot about one city block from the south entrance to the park. Other free and paid parking is coming online in 2018, watch for signs.

The average wait for a shuttle bus in Springdale is fifteen minutes or less. The wait is longer in the morning and evening, but shorter during peak hours. The shuttle schedule is subject to change. Please check at the shuttle stops and online at ZionGuide.com current information.

# 2018 ZION SHUTTLE SCHEDULE

Mar 10-May 12 May 13-Sep 30 Oct 1-Oct 28 Oct 29-Nov 10

Zion Canyon Shuttle	7.00	•	•	7.00	TDD
First Bus from Zion Canyon Visitor Center	./:00 am	1 0:	:00 am	/:00 am	IRD
Last Bus to Springdale Shuttle					
from Temple of Sinawava	. 8:15 pm	1 9:	:15 pm	7:15 pm	No service
from Zion Lodge	. 8:30 pm	1 9:	:30 pm	7:30 pm	No service
Last Bus from Zion Canyon Visitor Center	. 7:30 pm	n8:	:30 pm	6:30 pm	TBD
from Temple of Sinawava					
Springdale Shuttle					
First Bus from Majestic View Lodge	. 8:10 am	1 <i>7</i> :	:10 am	8:10 am	No service
from Zion Canyon Villiage					
Last Bus to Zion Canyon Shuttle					
from Majestic View Lodge	. 9:15 pm	10:	:15 pm	8:15 pm	No service
Last Bus from Zion Canyon Villiage	. 9:00 pm	n10:	:00 pm	8:00 pm	No service



**APRIL GATES** REALTOR' 10 N 100 W Hurricane, UT 84737

mobile 435.632.8869 office 435.635.4636



If you or anyone you know is interested in a showing of any of these fabulous properties contact me today! You won't want to miss them!

FEEL FREE TO CALL TODAY!

837 W 225 N I VIRGIN, UT **BATHS** 

**BEDROOMS** 

**SQUARE FEET** 2,895

Asking Price \$495,900

MLS #18-192377

# .73 ACRE ON ZION PARK BOULEVARD

**DUPLEX LOT** 

Asking Price \$275,000

MLS #17-189981

# 3008 NAVAJO WAY 39 | SPRINGDALE, UT

Asking Price \$219,000

MLS #18-190698

# 15 HOPI CIRCLE | SPRINGDALE, UT

Asking Price \$169,500

MLS #18-192409

# LOT 17 ANASAZI WAY #17 | SPRINGDALE, UT

Asking Price \$164,900

MLS #16-175875


www.zioncanyonrealestate.com











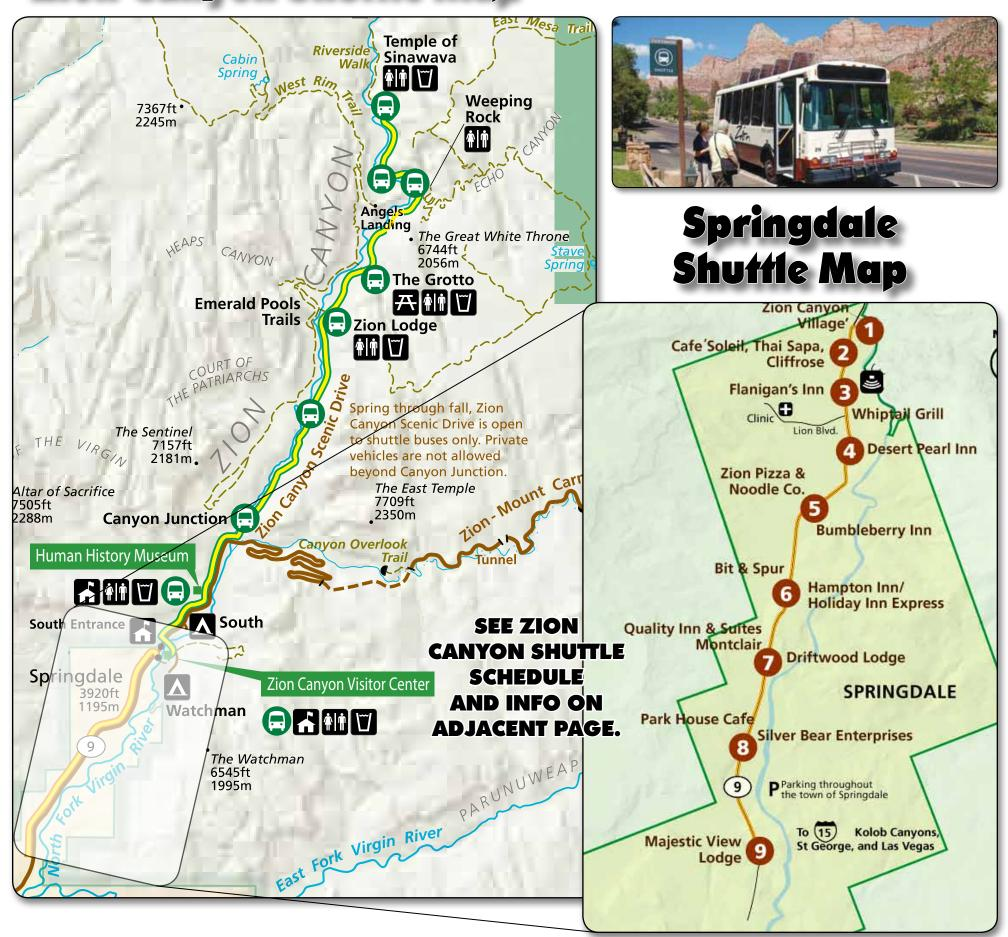


Clean Restrooms • Open 7 days Beer • Ice • Espresso • Propane Gift Shop with over 100,000 Items

**Mention this ad for 20% off at the Trading Post** 

Junction of US 89 & HWY 9 • Tourist info: (435) 648-2030

# Zion Canyon Shuttle Map







# Springdale Utah Town Map





Breakfast, Artisan Panini Sandwiches, Salads, Pizza, Espresso Beverages and Smoothies





# GUIDE TO UTAH'S LIQUOR

If you order an alcoholic drink at the restaurant bar, don't be surprised when the bartender asks you to order some food with your drink. In Utah, restaurants may only serve alcoholic beverages with food. Customers don't have to order food each time they buy another drink. The beer sold in grocery stores and gas stations, and tap beer is a bit weaker in Utah, limited to 3.2% alcohol content by weight (4.0% by volume), about 0.5% less than a typical American domestic beer. You can buy full-strength beer, along with liquor and wine, in a state-operated liquor store. Please remember to tip your servers and drink responsibly! The Útah State Liquor Store in Springdale is located inside the Switchback.





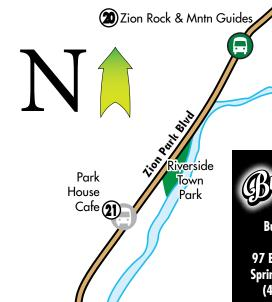




Bit & Sp











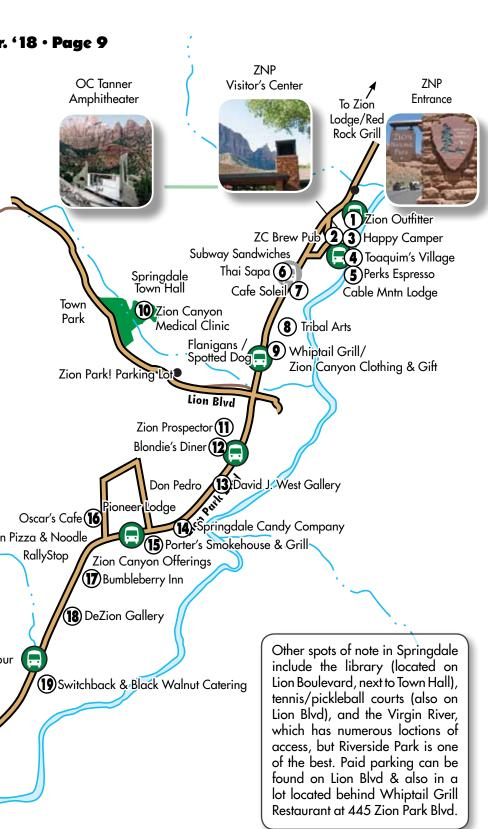






# Get much more Zion~Springdale info at ZionGuide.com

























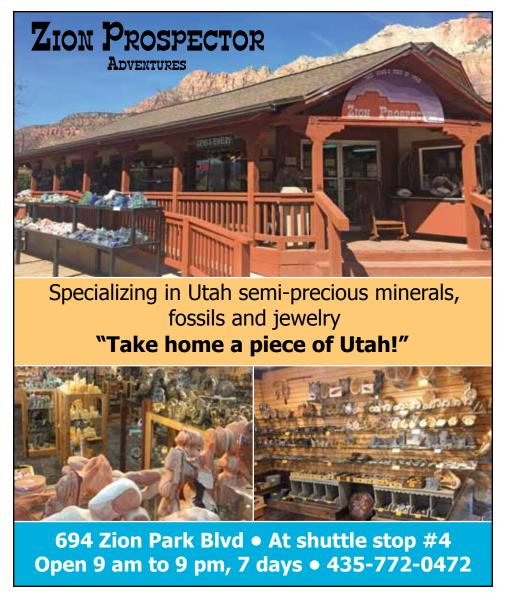


Extensive Collection of Authentic Native American art from the Southwest

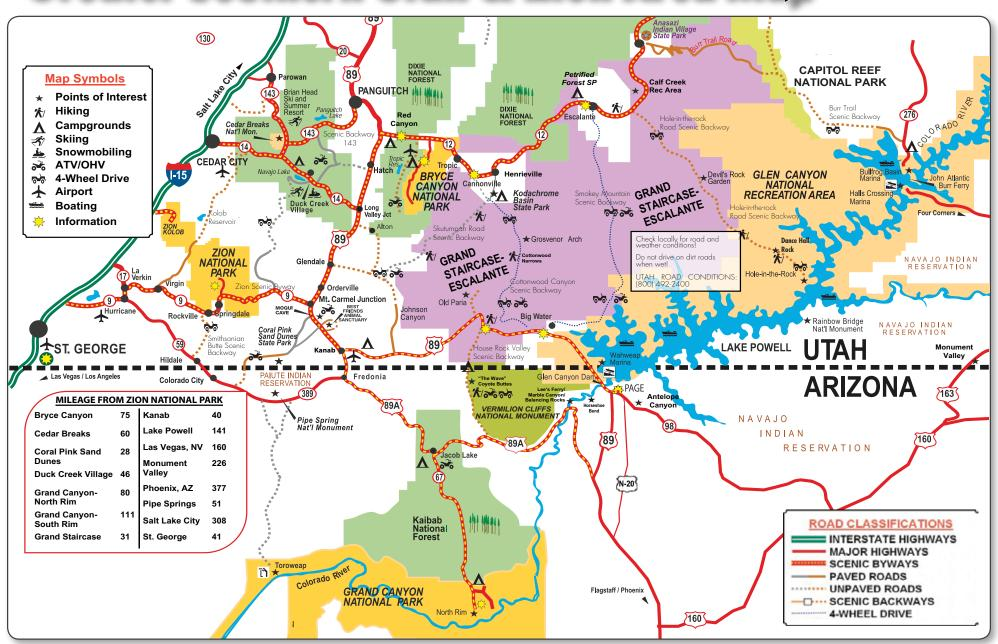
291 Zion Park Blvd. Springdale, Utah (435) 772-3353 • www.TribalArtsZion.com

145 Zion Park Blvd. Springdale, UT • (435) 772-2420





# Greater Southern Utah & Zion Area Map







You have seen it done on TV, your grand-dad used to do it, now it's your turn... come flirt with fire!

Experience a hands-on introduction to the age-old craft of blacksmithing. Forge lasting memories and a keepsake project in these 1-hr & 2-hr classes. Great fun for families, small groups & couples. Evening/weekend classes.

Located 3 miles from the city center of Kanab, UT.

Space is limited. Book today at **BLACKSMITHADVENTURES.COM** 

Moqui Cave is a museum of natural history showcasing Native American artifacts, dinosaur tracks, fossils, and one of the largest fluorescent mineral displays in the US. There is also a

large gift shop. 5.5 miles North of

435-644-8525



# **Best Western East Zion** Thunderbird Lodge



Zion Park 12 miles (19km) • Bryce Canyon 60 miles (96km) • Grand Canyon 85 miles (136km)

Junction of Scenic Byways: US-89 & SR-9 East Zion Mt. Carmel Junction, Utah 1-888-848-6358



MASSAGE, YOGA, & FINE ART



Call to book your appointment today: 435-644-8942 office, 435-899-9436 cell 67 West 200 South • Kanab, UT. 84741

yelp

Or request an appointment on Yelp.



# Southern Utah State & National Parks

ANASAZI STATE PARK MUSEUM - This ancient Indian village in the heart of Utah's canyon country was one of the largest Anasazi communities west of the Colorado River. The site is believed to have been occupied from A.D. 1050 to 1200. The village remains largely unexcavated, but many artifacts have been uncovered and are on display in the newly remodeled museum. Anasazi State Park is in the picturesque town of Boulder on State Route 12. Group and individual picnic areas are available. There is no camping. (435) 335-7308.

**BAKER** - Baker Reservoir is a small lake on the Santa Clara River four miles north of Veyo on Utah State Route 18. It is a 63-acre lake with an average depth of about 20 feet. Many people come to the reservoir to camp at one of its 10 campsites and to fish. The reservoir is stocked with rainbow trout and contains brown trout, green sunfish, crayfish, redside shiner, and mountain sucker. It has picnic areas and vault toilets. There is a fee for visiting the reservoir and no boat ramp.

**BRYCE CANYON -** Bryce Canyon National Park is a scientist's laboratory and a child's playground. Because Bryce transcends 2,000 feet of elevation, the park exists in three distinct climatic zones: spruce/fir forest, ponderosa pine forest and pinion pine/juniper forest. This diversity of habitat provides for high biodiversity. Here at Bryce, you can enjoy over 100 species of birds, dozens of mammals, and more than a thousand plant species. (435) 834-5322.

**CEDAR BREAKS** - Sitting at over 10,000 feet and looking down into a half-mile deep geologic amphitheater. Come wander among timeless bristlecone pines, stand in lush meadows of wildflowers, ponder crystal-clear night skies and experience the richness of our subalpine forest. Just four miles off Utah Highway 148, you'll find the Cedar Breaks National Monument parking lot.

**CORAL PINK SAND DUNES** - At an elevation of 6,000 feet and 12 paved miles off U.S. Highway 89 near Kanab, this park provides a fantastic setting for camping, hiking, OHV riding or just playing in the sand. A 265-acre conservation area prohibits motorized vehicles in order to protect the Coral Pink beetle (found nowhere else in the world) and its habitat. The mule deer, jackrabbit, kit fox, coyote, and many small rodents also make the park their home. (435) 648-2800.

**DEAD HORSE POINT -** Dead Horse Point State Park is perhaps Utah's most spectacular state park. Dead Horse Point is a promontory of stone surrounded by steep cliffs near Moab. The overlook at Dead Horse Point is 6,000 feet above sea level. Two-thousand feet below, the Colorado River winds its way from the continental divide in Colorado to the Gulf of California, a distance of 1,400 miles. (435) 259-2614.

**DINOSAUR TRACKS** - The St. George Dinosaur Discovery Site at Johnson Farm is home to exceptionally well-preserved dinosaur tracks, some displaying skin impressions. These tracks, along with hundreds of fossil fish, plants, rare dinosaur remains, invertebrates' traces, and important sedimentary structures, show evidence that this site was produced along the western edge of a large, Early Jurassic (age between 195-198 million years ago) freshwater lake. (435) 574-3466.

**ENTERPRISE** - There are two reservoirs in the Bull Valley Mountains 10 miles southwest of the town of Enterprise. The main one is Upper Enterprise Reservoir, about 250 acres with an average depth of about 50 feet, while Lower Enterprise Reservoir is 79 acres. Many come to the reservoir to camp, fish hike, and boat. The Honeycomb Campground is situated between both lakes and has 21 campsites and flush toilets. There is a boat ramp on Upper Enterprise Reservoir and several fishing areas around both reservoirs. Fishermen will find rainbow trout and smallmouth bass here. Fees are charged.

**FOUR CORNERS -** The Four Corners is the only place in the U.S. where four states come together at one place: Arizona, New Mexico, Utah and Colorado. Here, a person can put each of their hands and feet in four states

Hiking Tours

**Custom Tours** 

at the same time. The unique landmark is on Navajo Nation land and is open for visits from the public. West of U.S. Highway 160, 40 miles southwest of Cortez, Colo. (928) 871-6436.

**GRAND CANYON -** A World Heritage Site encompassing 1,218,375 acres on the Colorado Plateau in northwestern Arizona. The land is semi-arid and consists of raised plateaus and structural basins typical of the southwestern United States. (928) 638-7888

GRAND STAIRCASE-ESCALANTE NATIONAL MONUMENT - Nearly 1.9 million acres of America's public lands and located between Bryce Canyon and Glen Canyon Recreational Areas. From its namesake Grand Staircase of cliffs and terraces across the rugged Kaiparowits Plateau to the beauty of the Escalante River Canyons, the Monument's size, resources, and isolated location provide amazing opportunities.

**GUNLOCK** - In scenic red rock country, 15 miles northwest of St. George, lies the 240-acre Gunlock State Park and Reservoir where year-round boating, water sports, and quality fishing for bass and catfish attract visitors. Facilities include boat launching ramp and pit privies. (435) 628-2255.

**LAKE MEAD** - Lake Mead National Recreation Area offers a wealth of things to do and places to go year-round. Its huge lakes cater to boaters, swimmers, sunbathers and fishermen, while its desert rewards hikers, wildlife photographers, and roadside sightseers. It is also home to thousands of desert plants and animals adapted to survive in an extreme place where rain is scarce and temperatures soar. (702) 293-8990.

LAKE POWELL - In Glen Canyon National Recreation Area is one of the world's great places for houseboating! The 186-mile-long lake offers sandy beaches, cool blue water, and exceptional red-rock scenery. It is excellent for boating, skiing, kayaking, and fishing. Boat or hike to Rainbow Bridge, or explore any of its many canyons or sand dunes. (928) 608-6200.

**PINE VALLEY** - Pine Valley Reservoir is a beautiful place for fishermen to fish brook trout and rainbow trout. The reservoir is near the Pine Valley Recreation Complex, which has over 150 campsites with picnic and restroom facilities. This area is greener than most other parts of southwestern Utah with pine and pinion trees, and many come to enjoy camping and hiking. It is west of the town of Central. (435) 652-3100.

**QUAIL LAKE -** Quail Creek State Park provides excellent year-round camping, picnicking, boating, and trout and bass fishing in sunny southwest Utah. The park is three miles east of the Interstate 15 Hurricane exit on Utah State Route 9. Facilities include 23 campsites, modern restrooms, a fish cleaning station, and two covered group-use pavilions. (435) 879-2378.

**SAND HOLLOW** - Looking to fish? Swim? Ride your ATV in the sand? Do all that and more at Sand Hollow State Park, located between St. George and Hurricane. Bring your boot, a picnic, and some fishing gear for a fun day on the reservoir, or watch the kids swim while you relax on the beach. Load up your RV or tent and settle in for a nice campout, or ride your ATV in the dunes of Sand Mountain. (435) 680-0715.

**SNOW CANYON -** Named after early Utah leaders Lorenzo and Erastus Snow, Snow Canyon State Park begins just outside of Ivins and stretches northward. Spectacular scenery includes towering red and white sandstone cliffs, black lava formations, and even a waterfall that appears during heavy rain. Snow Canyon offers 16 miles of hiking trails, beautiful sand dunes, technical rock climbing sites, horseback riding, year-round camping, nature studies, and wildlife viewing. This park is a favorite for locals and visitors alike. [435]

**ZION -** With breathtaking views, numerous hiking attractions of all difficulty levels and some of the most spectacular scenery on earth, Zion National Park and its surrounding areas attract thousands of visitors every year. This natural wonder is not only a mecca of recreational activity, but Zion and nearby

Springdale host numerous cultural activities, as well. There's something for everyone in Zion – whether you're looking for a challenging hike or a fun excursion for the family. (435) 772-3256.



Organic On-site Garden • Vegetarian friendly Dog-friendly Patio Dining • Famous Desserts



Open 5-9 pm Tuesday - Sunday 198 S 100 E • Kanab • (435) 644-2848

# "LIVE WHERE YOU LOVE TO PLAY!"



La Estancia is a beautiful Planned Community ideally located just two minutes from the heart of down town Kanab but close to all of the natural wonders that have made Southern Utah famous. The world famous Best Friends Animal Sanctuary is just 5 miles north of La Estancia (visitors are welcome). If you are an outdoors person, then you will love having the National Parks in your back yard from Brian Head ski area, to Lake Powell, to Zion and Grand Canyon National Parks, you'll never run out of outdoor activities. La Estancia instills the sense of a remote retreat thanks to unmatched views and luxury home values you'll have to see to believe.







The La Estancia real estate market includes a selection of magnificent view lots as well as a variety of move-in-ready or build-to-suit homes that will ignite your imagination.

If you are looking for a place to move that has everything to offer for the outdoors adventurer or you are looking for a place to retire and spend time doing the things that you love then you will love spending your days enjoying the incredible beauty outside your backdoor here in La Estancia. People really do fall in love with the Kanab area because it is all about people and togetherness, and you will find others who enjoy the same things you do. Learn more about the outdoor activities nearby, and you'll see for yourself all that we have to offer.

# Homes starting in the mid \$260,000s!








# The **HOME** Team

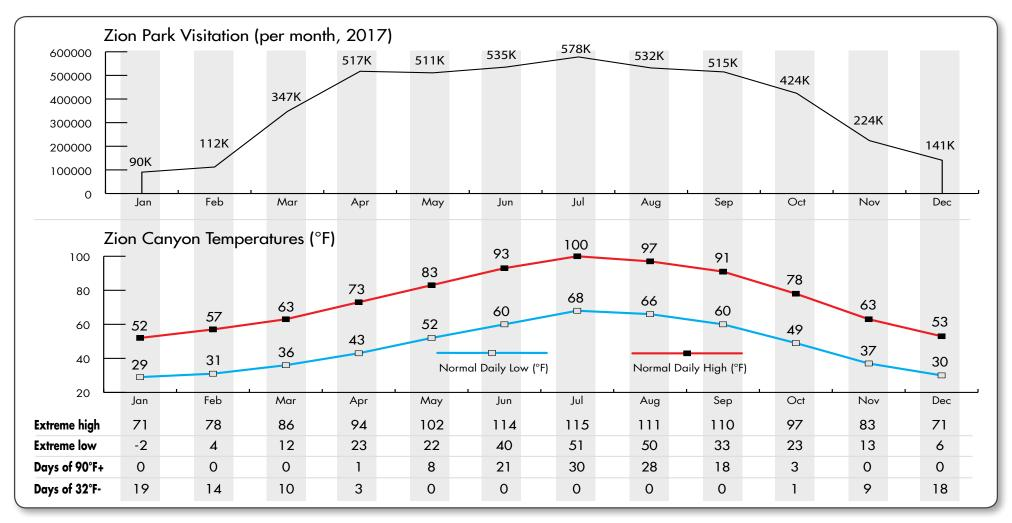
Becky Glover 435-691-1227 Ben Clarkson 435-689-0205 Ben@Kanab.net

For photos, info & video Text 128940 to 35620



435-644-5525 • KanabTourCompany.com

KanabTourCompany@gmail.com









# Popular Zion Hikes

Warning: These hikes are *very* popular and often overcrowded. While they are well worth doing, expect them to be a little congested.

If you are feeling up to some of the more difficult hikes, try some of these popular hikes

# Angels Landing via West Rim Trail

Possibly the most popular hike in Zion, Angels Landing takes around four hours to complete and covers just under 5 1/2 miles. As you work your way up the 1,488-foot change in elevation, you'll want to look out for long drop-offs. This hike is not for young children or people with a fear of heights. Be sure to enjoy, but be careful along the last section of the hike, which is a steep, narrow ridge to the summit. The hike starts at The Grotto.

# **Hidden Canyon Trail**

The Hidden Canyon Trail follows along a cliff face to the mouth of a narrow canyon. Look out for long drop-offs during the 850-foot change in elevation. The hike should take around three hours and is just under 2 1/2 miles. You'll find the trailhead at Weeping Rock.

# Observation Point via East Rim Trail

This hike climbs through Echo Canyon to a viewpoint of Zion Canyon and offers access to Cable Mountain, Deertrap, and East Mesa trails. Plan for at least half of a day as this hike takes around five hours to complete and stretches over 8 miles. The 2,148-foot change in elevation from start to finish has long drop-offs, so be careful. Like Hidden Canyon Trail, this hike starts at Weeping Rock.

# The Narrows via Riverside Walk

A full-day hike at 8 hours, the Narrows can pose extra dangers depending on the

weather. High water levels can prevent access to the Narrows, so be sure to check with the visitor center before beginning this 9 1/2-mile hike. You'll start this hike at Temple of Sinawaya.

# Kolob Arch via La Verkin Creek

Getting to Kolob Arch via the La Verkin Creek Trail follows Timber and La Verkin creeks and connects to the trail to Kolob Arch, one of the world's largest freestanding arches. A full-day hike, it will take around 8 hours to finish the 14-fourteen mile trip. This hike starts at Kolob Canyons Road.

If you are looking for something more moderate, try some of these mid-range hikes.

#### Watchman Trial

Starting at the Zion Canyon Visitor Center, this hike takes about two hours and covers

just under 3 miles. The 368-foot elevation has some minor drop-offs and ends at a view point for Tower of the Virgin, lower Zion Canyon, and Springdale.

#### Middle Emerald Pools Trail

A two-hour hike, Middle Emerald Pools has long drop-offs. The unpaved trail to the Middle Emerald Pools has loose sand and slippery rocks. You'll cover two miles in 2 hours over the course of a 150-foot elevation gain. The hike starts at Zion Lodge.

# **Upper Emerald Pool Trail**

Starting at Zion Lodge, this is a shorter trail covering one mile in about an hour. You  $\,$ 

will rise 200-feet in elevation, and there are minor drop-offs.

#### **Kayenta Trail**

This two-hour hike starts at the Grotto and goes for two miles. You'll gain 150 feet in elevation, and the trail does have long dropoffs. This unpaved climb connects the Grotto to the Emerald Pools trails.

#### Canyon Overlook Trail

Starting at Zion-Mt. Carmel Highway, this one-hour hike provides a 163-foot gain in elevation over the course of a mile. This rocky and uneven trail ends at a viewpoint for Pine Creek Canyon and lower Zion Canyon. While this trail is mostly fenced,

there are long drop-

#### Taylor Creek Trail

You'll begin this five-mile hike at Kolob Canyons Road. It should take around 4 hours to complete and provides a 450-foot gain in elevation. Larger groups may need to split up, as

this hike limits 12 people to a group. It follows the Middle Fork of Taylor Creek past two homestead cabins to Double Arch Alcove.

## **Timber Creek Overlook Trail**

A quick hike, the Timber Creek Overlook Trail covers just one mile and 100 feet in elevation gain. It can be done in about 30 minutes. The trail follows a ridge to a small peak with views of Timber Creek, Kolob Terrace, and Pine Valley Mountains.

Those looking for something **less** strenuous should check out these easy hikes.

Pa'rus Trail

Starting at the Zion Canyon Visitor Center, this two-hour hike covers 3 1/2 miles and rises 50 feet in elevation. A paved trail that follows the Virgin River from the South Campground to Canyon Junction, Pa'rus Trail is wheelchair accessible and is open to both bicycles and dogs.

# **Archeology Trail**

Also starting at the Zion Canyon Visitor Center, this short half-hour hike covers just under half a mile and rises 80 feet in elevation, making it a short but steep trail. This trail offers trailside exhibits and views of several prehistoric buildings.

#### **Lower Emerald Pool Trail**

This paved trail leads to the Lower Emerald Pool and waterfalls. It also connects to the Middle Emerald Pools Trail. It should take about an hour and covers just over one mile with 69 feet in elevation gain.

#### **Grotto Trail**

Starting at Zion Lodge or the Grotto, this trail connects the two locations and can be combined with the Middle Emerald Pools and Kayenta trails to create a 2 1/2-mile loop. The non-loop version should take about 30 minutes and rises 35 feet over one mile.

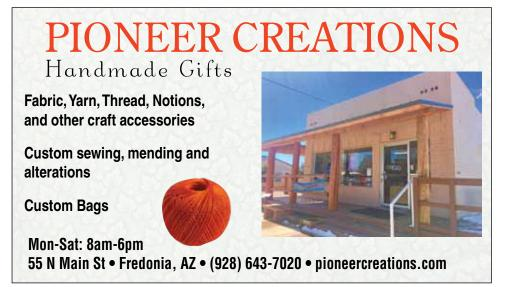
## **Weeping Rock Trail**

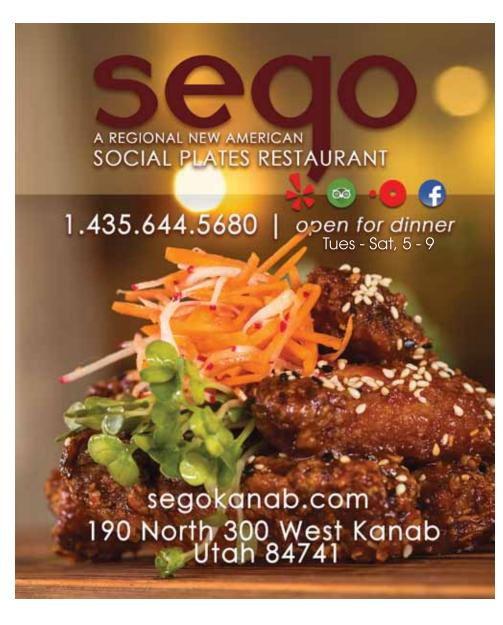
A short but steep hike, the Weeping Rock Trail offers trailside exhibits. This paved trail ends at a rock alcove with dripping springs. It rises 98 feet over just under a half mile. It can be completed in about 30 minutes.


# Riverside Walk

Starting at Temple of Sinawava, this 1 1/2-hour hike cover just over two miles and rises 57 feet in elevation. While it is wheelchair accessable, there are minor drop-offs. The trail, which is paved, offers trailside exhibits as it follows the Virgin Rivet along the bottom of a narrow canyon.





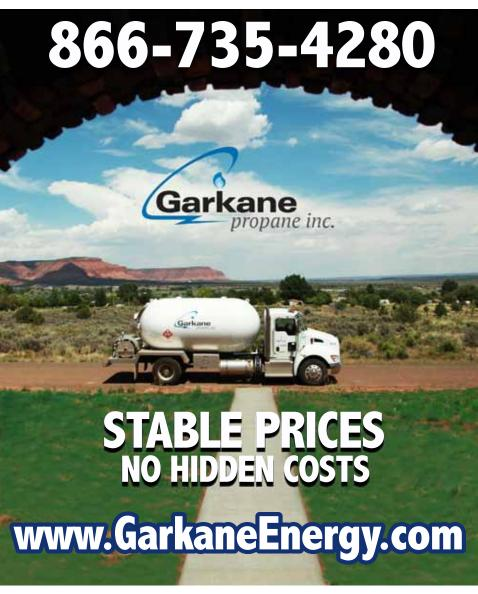




# Less-Traveled Zion Hikes

Hiking is popular in Zion National Park, and popular hikes are seeing record visitation at peak days and times. For a less congested trek, consider these less-traveled hikes.





#### Chinle Trail

By Greta Hyland

The Chinle Trail, located outside of the main tourist areas of Zion Nation Park, is one of those great backcountry winter hikes. Chinle Trail is an off-the-beaten-path trail located in the lower elevation west desert wilderness area, offering wide vistas, desert landscapes, and a reprieve from the more touristy trails in the park. Though it's a long trail, it's a mellow hike that can be cut off whenever you feel like turning around. It's a great hike with kids because it's not treacherous, slippery, or steep. Avoid it after snow or rain as it will be muddy.

The Chinle Trailhead starts outside of

Zion, south of Springdale. If you are coming from St. George, the turn is about a block before you hit the apple orchard and stand as you leave Rockville off of State Route 9. There is a parking area off the right of Anasazi Way near the Anasazi Plateau housing development. If you hit houses, you missed it. And yes, the trail starts below the housing development and

takes you right through it. Don't worry though, it doesn't last long.

Shortly after you get through the housing development, you will hit a sign letting you know you are entering the Zion Wilderness. At this point, you can breathe a sigh of relief, because you have gotten away from civilization to enjoy nature, and chances are that you won't see another soul until you return to your car.

The trail is 15.4 miles round trip and can even connect you to the Coal Pits Wash trail if you decide to grab a permit and camp there overnight. Just remember that if you decide to do the whole hike in one day, plan ahead. You don't want to run out of daylight.

In fact, bring a headlamp just in case, and go enjoy one of the less visited areas Zion has to offer.

#### Northgate Peaks

By Don Gilman

The Northgate Peaks trail in the Kolob Terrace section of Zion National Park is an amazing trail with spectacular views. The trail itself is nearly flat, making it a perfect hike for families. The payoff at the end is the vistas of the twin Northgate Peaks and the North Guardian Angel. Added possibilities are ascents of any of the peaks, including the technical route up the northeast ridge of North Guardian Angel.

To reach the Northgate Peaks trailhead,

take State Route 9 to the town of Virgin. Turn left onto Kolob Terrace Road. Drive for 15.7 miles through increasingly spectacular country until the short spur road (on the right) for the Wildcat Trailhead is reached. Drive a few hundred feet to the large parking area.

The trail heads east across grassy plains and stands of Ponderosa Pine with dynamite

views of the towering Pine Valley Peak to the west. Soon the trail will be fully in the forest, with limited views. After 0.9 miles, the junction with the Hop Valley trail is reached. Continue east, and 0.1 miles further, the junction with the Northgate Peaks Trail is reached. Head south on this trail for another 1.1 miles until the end of the official trail is reached at a rocky basalt bluff with epic views of the Northgate Peaks to the east and west and of North Guardian Angel to the south.

For families with young children, this makes an excellent turnaround spot. For advanced climbers, North Guardian Angel and the Northgate Peaks await.

# Coming soon in Kanab!



KANAE

# KANAB MOTHERS DAY 10K

# May 12, 2018

It's a beautiful course (sanctioned by USA Track and Field) along Hwy 89 from Moqui Cave to the Kanab City Park--vermillion cliffs, Kanab Creek, blue skies! Register online at www.runnercard.com. (Packet pick up and late registration is May 5th between 5 & 8 pm at the Kanab City Office Building). Registration is only \$25 until April 30th. After the

30th, registration is \$30 each. Group registration for groups of 4 is only \$20 each through the end of March! Kids under 12 register for \$15! Late registration the night before is \$35. PLEASE pre-register.

visitsouthernutah.com





Offering complimentary full hot breakfast, free high speed internet, indoor pool & Jacuzzi, 24 hour gym, & guest laundry.





Book online at www.ihg.com or call us! 217 S 100 W • Kanab, UT • (435) 644-3100



# **FULL SERVICE GROCERY STORE**



Custom Full Service Meat Ice • Dry Ice • Bakery • Deli Large Fresh Produce Section

# **KANAB'S #1 STOP FOR FUEL & SNACKS**



New Automatic Car Wash New Hand Wash/ RV Wash RV Supplies/RV Dump








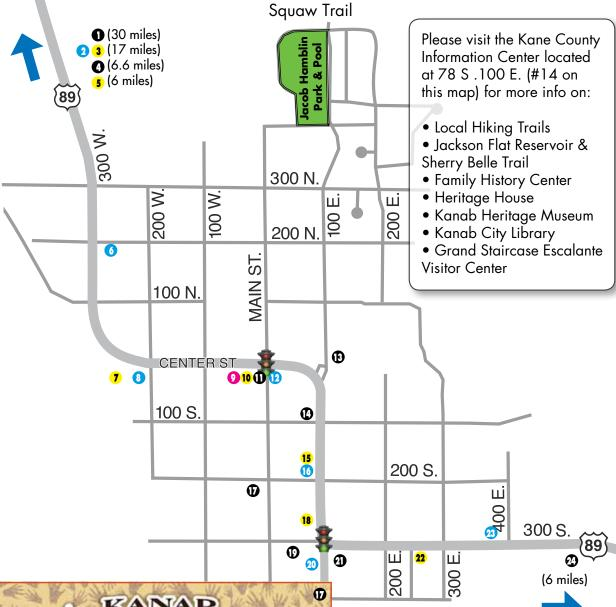
Stage Stop 435-644-5292 • Glazier's Market 435-644-5029

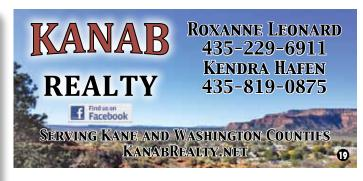
# Kanab Utah City Map











# Ready to buy? Call me! Utah

ERA PROPERTIES, INC.

Audrey Lathim, Realtor 7 West Center Kanab, UT 84741 Direct 435.689.0998 Office 435.644.3817 AudreyLathim@outlook.com eraUTAH.com



12

jakey leigh's

M - F: 7am - 3pm • Sat & Sun: 8am - 2pm

- Baked goods made from scratch Quality Fresh Ingredients
- Breakfast and Lunch Sandwiches
- Dog-Friendly Outside Seating Featuring New York Style **Homemade Bagels**

4 East Center Kanab, UT 84741 (435) 644-8191

260 East 300 South • Kanab, Utah • 435-644-5877

Visit Honey's Marketplace on Facebook for the latest deals and at www.honeysmarketplace.com



Call to book your appointment today:

435-644-8942 office, 435-899-9436 cell



89A



# EAST ZION & KANAB'S FEATURED RESTAURANTS FROM ZION GUIDE **Address** Drinks/Vegan WI-FI Restaurant (Listed Alphabetically) **Phone** Hours (W)ine, (B)eer, (M)ixed Drinks, (E)spresso, (V)egan items on menu Sego Restaurant 190 N 300 W, Kanab (435) 644-5680 W, B, M E, V 6-10pm Tues-Sat Yes Thunderbird Restaurant Junction of Hwy 89 & SR-9... (435) 648-2262 W, B, E 7am-11pm daily during season Yes EAST ZION & KANAB'S FEATURED SERVICES, SHOPS & GALLERIES FROM ZION GUIDE **FOR EMERGENCIES DIAL 911**

Audrey Lathim, Realtor Best Friends Animal Sanctuary Blacksmith Adventures The Canyons Collection Dreamland Safari Tours TERA Utah Properties GarKane Energy Tanab City Tanab Massage Manab Realty
Kane County Visitors Bureau
Karen Heet (Adobe Realty) Mystic River Adventures

7 West Center, Kanab 5001 Angel Canyon Rd, Kanab 2450 South Hwy 89, Kanab 190 N 300 W, Kanab Serving the greater Kanab area 7 West Center, Kanab 1802 S Hwy 89A, Kanab 37 North 100 East, Kanab 67 West 200 South, Kanab 310 South 100 East, Kanab 78 S 100 E, Kanab 323 South 100 East, Kanab 5000 Hwy 89, Glendale

(435) 689-0998 (435) 644-2001 (575) 313-4650 (435) 644-8660 (435-644-5506 (435-644-2606 (435) 644-5026 (435) 644-2534 (435) 644-8492 (435) 229-6911 (435) 644-5033 (435) 644-2232 To get your business on this map and directory please call Josh at 435-632-1555 for details.

(435) 648-2823

**10** Red Rock Homes **1** Security Finance of Kanab Shops (Listed Alphabetically) 15 American Goods 18 Glazier's Market 22 Honey's Marketplace Little Hollywood 5 Moqui Cave 29 Pioneer Creations 10 Terry's Photo Shop

3 White Mountain Trading Post **Entertainment** Redstone Theater

1875 South Hwy 89, Kanab (435) 644-3225 310 S 100 E #12, Kanab (435) 644-8904 176 S 100 E, Kanab (435) 644-5525 264 S 100 E, Kanab (435) 644-5029 (435) 644-5877 260 E 300 S, Kanab (435) 644-5337 297 W Center St, Kanab 4581 US-89 (435) 644-8525 (928) 643-7020 55 North Main, Fredonia 19 W Center St, Kanab (435) 689-0443 10 W Hwy 9, Mt Carmel (435) 648-2030 29 W Center St, Kanab (435) 644-2334



SOUTH FORK INDIAN CANYON - 6 MILES ROUND TRIP