

VISIT KANAB HERITAGE HOUSE, MUSEUM DURING JACOB HAMBLIN DAYS. SEE STORY ON PAGE 5.



For reservations call (435) 772-3700 or www.switchbackgrille.com



Welcome To Zion! From your friends at Zion Guide

ZION GUIDE CONTENTS

Events

Zion Area Annual Events Calendar	7
Zion Area Event Articles	5
Zion Area Monthly Events Calendar	6
Hiking	
Loss Transition The relification	15

Less-Traveled Zion Hikes	. 15
Popular Zion Hikes	. 14
	-

Maps

Greater Southern Utah & Zion Area Map	
Kanab Utah Business & Services Map	
Springdale Utah Business & Services Map	
Zion National Park Map	13

Shuttle & Parkina

Zion Cayon Shuttle & Parking Info	
Zion Canyon Shuttle Map	
Tips & Info	
Guide to Utah's Liquor Laws	10
New to Zion for 2018	
Safety, General, & Minimizing Impact Tips	
Southern Utah State & National Park Listing	

Published by The Independent, St. George, Springdale, & Kanab, UT. 435-656-1555.

Zion Visitation and Temperature Graph 12

Top Things To Do In Zion



Get some areat hiking in

Zion National Park is known for its scenic landscape and unrivaled hikes. No matter your fitness level, there are hikes here for you. Please go to ZionGuide.com to see the details on many area hikes. Spend a day in Springdale

Springdale is unique to our national park system in that it is almost completely surrounded by Zion National Park. So when you're in Springdale, you're right in the middle of Zion Canyon.

Catch an event

Not only does Zion Brew Pub have live music every Saturday, the property also hosts a handful of events throughout the year, as do the Bit and Spur restaurant, Tanner Amphitheater, Bumbleberry Inn, Wildcat Willies, and several other locations.

Try a guided tour

Jeep, helicopter, ATV, canyoneering, horseback riding, or mountain biking, guided tours are all available. Many of these tours take you outside Zion National Park boundaries and give you a unique perspective on Zion's canyons and plateaus from surrounding areas of southern Utah. Check out ZionGuide.com for listings and ads.

Visit the east side of Zion and spend a day in Kanab

The east side of Zion is generally less crowded, making hikes more accessible and private. These are some of the most enjoyable hikes in the canyon. You can spot wildlife you won't see elsewhere in the canyon. The city of Kanab, situated east of the canyon, is full of unique attractions, like the Little Hollywood Movie Museum and the Best Friends Animal Sanctuary.

Take lots of pictures, leave only footprints

Be sure you've got extra charged batteries, smartphone cables, and memory cards so you can capture all the magic of Zion National Park. Additionally, there are numerous photo tour and guiding companies to assist you. Thank you for visiting the Zion National Park area



ZionOutfitter.com



STAY NEAR ZION... **AT A GREAT PRICE!**

Located in St. George, UT, the Red Lion is in the center of many state and national parks.

rospectors ace pizza, pasta, salads, sandwiches

Mention this ad in Zion Guide for a special \$64 rate!*

ekends \$10 more

- Free Full Hot Breakfast Buffet
- Free WIFI
- Free Parking
- Pet Friendly!
- Game Room
- Fitness Room and Business Center
- Indoor Whirlpool
- Heated Indoor & Outdoor Pool
- Complimentary Downtown Shuttle
- Laundry Facility

Call 435-628-4235 to book special rate! 850 S. Bluff St., St. George, UT 84770

*Plus tax. With this ad at check-in. Based on availability. Not valid with other discounts, holidays or special events or pre made reservations. Live Entertainment Every Friday In June, 6-Close **Brick Oven Pizza** Pizza and Salad Bar Buffet (Available from lam to 4pm) Wine and Local Micro Brew Beers Available **Endless Fries with Hamburger Bar**



Open for Lunch & Dinner Located between St. George & Zion National Park in Hurricane, UT 982 West State • 435-773-0524

Safety Tips For Zion

Emergencies

For 24-hour emergency response, call 911 or (435) 772-3322. The Zion Canyon Medical Clinic is located in Springdale near the south entrance to the park. For hours, please call (435) 772-3226. Other medical clinics are located in Hurricane. The nearest hospitals are in St. George, Cedar City, and Kanab.

Hydrate and use refillable water bottles

It is easy to get dehydrated while hiking and walking in the desert, so pack along extra water, and be sure to take rest and water breaks on long hikes. There are a number of places to refill your water bottles in Zion National Park including the visitors' center and Zion Lodge as well as a new hydration station at the Springdale bus stop in front of The Bumbleberry Inn and Zion Canyon Brew Pub.

Be cautious near steep cliffs

Falls from cliffs on trails can result in death. Loose sand or pebbles on stone are very slippery. Be careful of edges when using cameras or binoculars. Never throw or roll rocks because there may be hikers below you. Stay on the trail. Stay back from cliff edges. Observe posted warnings. Please watch children.

Watch for Flash Floods

All narrow canyons are potentially hazardous. Flash floods, often caused by storms miles away, are a real danger and can be life threatening. You are assuming a risk when entering a narrow canyon. Your safety is your responsibility.

General Tips For Zion

Park in Springdale and ride the shuttle

It's highly recommended that you park near one of the furthest shuttle stops from Zion Canyon's south entrance in Springdale to help minimize traffic congestion coming through Springdale, backing up from the south entrance. The shuttle stops are now numbered 1 through 9, with 9 being the final stop at Majestic View Lodge. You can almost certainly avoid traffic and assure



your seat on a shuttle if you park near any of the 9 bus stops in Springdale

where there's free parking on the sides of State Route 9, in a handful of designated areas, and at your hotel if you're staying overnight. See our map in the center spread for full shuttle schedule, list of stops, and both free and paid parking areas.

To avoid the crowds, go early or later in the day

Often during peak times, the park runs at capacity and has more people than the shuttle system and trails can comfortably accommodate. Consider getting up extra early or trekking out midday after the initial rush has flooded in. You'll still want to ride the shuttle.

A note about pets

Leashed pets may be walked on the Pa'rus Trail. However, pets are not permitted on any other trails, on shuttles, in public buildings, or in the wilderness. Pets must be under physical control on a leash less than six feet long at all times. The interior temperature of a vehicle can quickly warm to dangerous levels. Avoid leaving animals in vehicles. Boarding kennels are available in Rockville, Kanab, Hurricane, St. George, and Cedar City.



Tips To Minimize Your Impact

Pack it in, pack it out & use recycling bins

Each month, Zion National Park pays many thousands of dollars to haul away waste collected from garbage cans and recycling bins. Your experience and that of everyone who visits Zion Canyon can be improved by never littering and making sure you pick up any trash you see along the way. Recycling bins are placed strategically throughout Zion Park, and it is highly encouraged for everyone to use them.



Please stay on the marked trails

Hiking off trails can lead to loss of vegetation, soil compaction, erosion, and unsightly scars on the landscape. Remember, if you bring it in, please pack it out.

Go before you go

It is always a good idea to use the restroom before you begin a hike since facilities are limited to select locations. If you do need to take care of your business, please pack it back out.

Be respectful to the wildlife

Feeding, harming, or capturing wild animals is illegal and can cause injury or death to the animal. Animals can become aggressive beggars when fed.

Please leave it how you found it

It is illegal to remove anything from Zion National Park, including flowers, rocks, or anything else that you might find. Do not write or carve on natural surfaces.

Tips To Maximize Enjoyment

Go on a less crowded hike

The most visited 10 to 12 hikes in Zion National Park have a lot of competition. If you'd rather not feel like you're in the line at a theme park, consider seeking out a less traveled path. Check out our newest features, Popular Zion Hikes and Less-Traveled Zion Hikes.

Consider coming back again in the low season

Starting in the fall, the number of visitors to Zion Canyon starts to dwindle, and by December it's significantly less than in the heat of the summer. It is simply a different experience to see Zion in the winter with the snow-capped monoliths. Most hikes are still accessible and are less crowded. You can also drive your car to the Temple of Sinawava parking lot. The shuttles stop running by November and don't start back until March.

Check out Kolob Canyons and Kolob Terrace Road

With gorgeous open spaces and plenty of dirt roads to explore, Kolob Terrace Road is one of Zion's better kept secrets that you won't want to miss. As you travel along the road, you'll notice the air getting cooler as you gain elevation, and you'll find plenty of beautiful views worth stopping at for a quick photo op. The Kolob Terrace Road turnoff is in Virgin, so watch for signs. Additionally, the Kolob Canyons area offers unique views of Zion and is located in the northwest corner of Zion National Park. The Kolob Canyons section of Zion National Park is located at Exit 40 on Interstate 15, 40 miles north of Zion Canyon and 17 miles south of Cedar City.

Get more great tips, as well as hikes, maps, business listings & more at ZionGuide.com.





If you or anyone you know is interested in a showing of any of these fabulous properties contact me today! You won't want to miss them! FEEL FREE TO CALL TODAY!

05 Serendipity Lan	e #5 <mark>SP</mark> I	RINGDALE, UT
BEDROOMS 4	BATHS 4	SQUARE FEET 3,000
Asking Price \$699,900	MLS #	# 18-193750
.73 ACRE ON ZIO	N PARK	BOULEVARD
DU	PLEX LOT	
Asking Price \$275,000	MLS	#17-189981

3008 NAVAJO WAY 39 | SPRINGDALE, UT

Asking Price \$219,000

MLS #18-190698


MLS #18-192409

15 HOPI CIRCLE | SPRINGDALE. UT

Asking Price \$169,500







801 Zion Park Blvd ~ Springdale, UT Across from La Quinta

www.davidjwest.com 435.772.3510

PHOTOGRAPHY

Amidst the grandeur of Zion National Park

LOT 17 ANASAZI WAY #17 | SPRINGDALE, UT

Asking Price \$164,900

MLS #16-175875

www.zioncanyonrealestate.com



nchise System LLC. A Realogy Company. All Rights Reserved. ERA Franchise System LLC fully support the principles of the Fair Housing Act pportunity Act. Each Office is Independently Owned and Operated. ERA, the ERA logo are registered service marks licensed to ERA Franchise your home is currently listed with another agent this is not a solicitation.



New to Zion for 2018

New to Springdale and Zion National Park in 2018 are on-street paid parking policies in Springdale, changes in the reservation policy for the park's South Campground, closures in the park's Kolob Canyon District for construction purposes, and new bike paths in Springdale.

Paid parking in Springdale

Since April, Springdale has implemented new on-street parking policies. All public streets in Springdale are now designated as paid parking, permit parking, or no parking. Free on-street parking is no longer avainable in Springdale.

Parking rates are \$1 for the first hour of parking and \$3.50 for each additional hour, or \$22 to park all day. Paid on-street parking will be enforced seven days a week from 6 a.m. to 6 p.m. The town will issue parking citations to vehicles parked in a no parking area, in a residential permit parking area without the appropriate permit, in a paid on-street parking zone without paying the required fee, and in other situations that violate the town's parking ordinance.

Springdale residents are eligible for residential parking permits that allow unlimited on-street parking on streets designated as residential permit parking areas or in any paid on-street parking area in town for two consecutive hours each day. Residents desiring to park in paid parking areas for periods longer than two hours will need to pay the appropriate parking fees described above. Residents can apply for residential parking permits at springdaleparking.com.

Information about the new paid parking policies is available at springdaleparking. com.

Bike paths in Springdale

Bike paths and lanes now exist through the entire length of Springdale. There is still a bike path from the Junction Chevron to Rockville. There are now clearly marked bike lanes from that Chevron to the park's south entrance at Zion Canyon Village. They are to be traveled in the same direction as automobile traffic. Bikes can be rented from two shops in Springdale as well as Zion Lodge, located inside the park. While electric bikes are allowed in Springdale, they are not allowed in the park.

South Campground reservations

In March, the South Campground at Zion National Park became accessible only by reservation. Reservations for campsites at the South Campground may be made two weeks prior to campers' arrival dates online at recreation.gov or by calling (877) 444-6777. Reservations are needed as the campground is full every night during the reservation season.

Campsite fees are \$20 per night for individual campsites and \$50 for group sites. Owners of Interagency Senior/Golden Age or Interagency Access/Access Passes receive a 50 percent discount on individual campsites. There is no discount on group sites, nor is there a discount on camping fees for Interagency Annual Passes.

Shaded tree sites can only accommodate vehicles with a maximum height of 12 feet

and 6 inches. More information on camping is available by calling (435) 772-3256.

Kolob Canyon closures

Access to portions of the Kolob Canyon District of Zion National Park is restricted due to construction that began May 1. All of Kolob Canyon Road, the visitor center, and the parking lot off of Interstate 15 will be closed to traffic during the seven-month project. The Taylor Creek Trail, the Timber Creek Overlook Trail, the Lee Pass Trailhead, and other areas served via Kolob Canyons Road will not be available to the public.

Visitors will be able to access the La Verkin Creek Trail and hike to the Kolob Arch via the Hop Valley Trail. They may access the Hop Valley Trailhead from the Kolob Terrace Road. Overnight trips require a permit. There are many surrounding state parks, U.S. Forest Service, and public land scenic areas to consider as alternatives to Kolob Canyons during this closure.

For more information visit ZionGuide.com



Specializing in Utah semi-precious minerals, fossils and jewelry **"Take home a piece of Utah!"**



694 Zion Park Blvd • At shuttle stop #4 Open 9 am to 9 pm, 7 days • 435-772-0472

ENJOY THE BEST VIEWS AND BEST FOOD IN SPRINGDALE!



SOUTHWESTERN FARE VEGETARIAN & GLUTEN-FREE OPTIONS BEER & WINE

THAI JA SAPA Natural Asian Café

Organic, Local and/or Natural Ingredients Western & Eastern Children's Menu 25% Dedicated Vegan Menu • 100% Wind Powered Business Celebrating our 16th Year!



198 Zion Park Blvd • Springdale at Zion National Park (435) 772-0510 • www.thaisapazion.com



Zion Area Events

VISIT KANAB HERITAGE HOUSE, MUSEUM **DURING JACOB HAMBLIN DAYS**

The history and beauty of Kanab will be celebrated at the annual Jacob Hamblin Days Festival June 15 and 16. Named after one of southern Utah's early and most influential settlers, Jacob Hamblin Days comes alive with rodeos, horse trail rides, hiking, and an educational seminar. The event also offers visitors the opportunity to visit the Kanab Heritage House and the Kanab Heritage Museum.

Commissioned to be built by Henry Bowman, a school teacher in Kanab who also opened the Bowman and Co. mercantile, the Kanab Heritage House was completed in 1894. The Heritage House was home to three prominent Kanab families before being preserved by the City of Kanab as a historical museum.

One of the things that make the home

unique is that it is completely furnished with period furniture, much of it original to the house as it was furnished by the Bowmans. The architecture and trim work are true to the Victorian era.

The Kanab Heritage Museum was built in 1939 and 1940. It originally served as the city's library. The museum follows the lives of a dedicated and hearty community through generations of photos, artifacts, and stories. The tour takes you into the "Little Hollywood" movie era when Kanab hosted the biggest movie stars and locals participated in filming as extras and livestock handlers.

find more info You can jacobhamblindays.com, at kanabheritagehouse.com, and kanabheritagemuseum.com.



205 Zion Park Blvd • Springdale • 772-0505



GET MORE EVENT INFO AT ZIONGUIDE.COM

DON PEDRO'S MEXICAN RESTAURANT



792 Zion Park Blvd • (435) 772-0123 Springdale, UT. At the La Quinta

Additional locations in St. George and Washington, Utah 567 S. Valley View Dr. (Green Valley) 435-673-0131 **Corner of Valley View & Dixie Drive** 1004 West Red Cliffs Dr., Washington • 435-251-8094

Deep Canyon Day Spa in Zion Canyon

 Theraputic Massages Exotic Wraps and Scrubs Luxurious Facials Manicure and Pedicure **Energy Healing Treatments**

Deep Canyon Adventure Spa

Spa Appointments at 435-772-3244 or info@flanigans.com

Flanigan's Spotted Dog Café - Open Daily



Dinners from 5pm Cuisines are handcrafted using fresh local produce, hormone-free meats and sustainability harvested fish.



Quality Native American Jewelry featuring: Hopi · Zuni · Navajo



Clean Restrooms • Open 7 days Beer • Ice • Espresso • Propane Gift Shop with over 100,000 Items

Mention this ad for 20% off at the Trading Post

Junction of US 89 & HWY 9 • Tourist info: (435) 648-2030

Dinner Reservations recommended **Express Breakfast Buffet** 7 am to 11 am includes: fresh fruit, yogurt, muffins and

eggs, bacon, sausage, french toast, biscuits and gravy.

435.772.0700

AWARD OF EXCELLENCE Since 2009

Wine Spectator



Zion Area Monthly Events Calendar

Multi-Day Events

BAR G WRANGLERS AT REDSTONE THEATER Mondays–Saturdays, 8 p.m. Country/western show band. \$20. theredstonetheater.com. 29 W. Center St., Kanab.

BLACKSMITH ADVENTURES 6 p.m. Experience a Andson introduction to the age-old craft of blacksmithing. Great fun for families, small groups, couples and indi-viduals. Taste of Fire 6–7 p.m., Flirt with Fire 7–9:30 p.m. blacksmithadventures.com. Blacksmith Adventures shop, 2540 S. Hwy 89A, Kanab.

Events by Day

FRIDAYS

LIVE MUSIC AT PEEKABOO WOOD FIRED KITCHEN 8–10 p.m. Free. 233 W. Center St., Kanab. SATURDAYS

p.m. Free. Zion Canyon Brew Pub, 95 Zion Park Blvd, Springdale. LIVE MUSIC AT ZION CANYON BREW PUB 6-9

Events by Date

Fri, June 1

JON STONE AT PEEKABOO KITCHEN 8 p.m. Free. Multi-instrumentalist Jon Stone from Louisiana plays acoustic folk on violin, mandolin and other strings. Peekaboo Kitchen, 233 W Center St, Kanab.

Sat, June 2

TOM BENNETT AT ZION CANYON BREW PUB 6-9 p.m. Tom Bennett is a traveling folk/blues singer playing dobro, harmonica, and foot percussion. 95 Zion Park Blvd., Springdale. Tues, June 5

AUSSIE FUNK JAM 9 a.m. Tween and teen workshop (11 and up). Fredonia Elementary Gym, 222 N 200 É, Fredonia.

DIDGERIDOO DOWN UNDER 10 a.m. All ages welcome. Fredonia Elemetary Gym, 222 N 200 E, Fredonia. Fri, June 8

CURTIS SALGADO AT THE BIT AND SPUR 10 p.m. Winner of the 2013 Blues Music Award for Soul Blues Male Artist of the Year, Soul Blues Album of the Year, and the coveted B.B. King Entertainer of the Year, Salgado effortlessly mixes blues, funk, and R&B with a delivery that is raw and heartfelt. 21 and older with ID. 1212 Zion Park Blvd., Springdale. Sat, June 9

3 HAT TRIO AT ZION CANYON BREW PUB 6-9 p.m. American Desert Music, mostly original with old-time cowboy and pioneer songs with a twist. 95 Zion Park Blvd., Springdale.

MESOZOIC AT JUNIPER RIDGE RESTAURANT AND SALOON 7 p.m. Mesozoic is a Kanab-based classic rock band covering everything from Pink Floyd to Journey. 2631 US-89A, Fredonia, Arizona.

TOM BENNETT AT PEEKABOO KITCHEN 8 p.m. Free. om Bennett is a traveling folk/blues singer playing dobro, harmonica, and foot percussion. Peekaboo Kitchen, 233

W Center St, Kanab

Tues, June 12

NATIVE AMERICAN HOOP DANCING 10 a.m. 230 E Horton St., Fredonia Fri, June 15

JONATHAN BRINKLEY AT PEEKABOO KITCHEN

8–10 p.m. Free. Jonathan Brinkley is a Singer/Songwriter/ Promoter. Peekaboo Kitchen, 233 W. Center St., Kanab. Sat, June 16

FREDONIA'S KILLER WHALES SWIM TEAM COMPETITION 8 a.m. Fredonia swimming pool, 20 N 200 E, Fredonia.

MASON'S JAR OF JAM AT ZION CANYON BREW

PUB 6 p.m. Free. An eclectic group of musicians with a collective forty years of experience performing. Their musical style is a mixture of folk, jazz, and rock. Zion Canyon Brew Pub, 95 Zion Park Blvd, Springdale.

JONATHAN BRINKLEY 8 p.m. Jonathan Brinkley is a singer-songwriter hailing from Portland, Oregon. Juniper Ridge Restaurant and Saloon, 2631 US-89A, Fredonia. Tues, June 19

THE W DUO 10 a.m. Lindsay and Russel Wulfenstein play folk and bluegrass music. Fredonia Elemetary School gym, 222 N 200 Ĕ, Fredonia.

Fri, June 22

JON STONE AT PEEKABOO KITCHEN 8 p.m. Free. Multi-instrumentalist Jon Stone from Louisiana plays acous-

<u> 1111</u>

EER LODGE

tic folk on violin, mandolin and other strings. Peekaboo Kitchen, 233 W Center St, Kanab

SOPHISTAFUNK AT THE BIT AND SPUR 10 p.m. Funk trio Sophistafunk blends fusion, funk, and hip hop aesthetics with Nintendo-style synths and socially conscious spoken-word poetry to create a dense and virtuosic performance experience that leaves audiences gasping for air. 1212 Zion Park Blvd., Springdale.

Sat, June 23

MYTHIC VALLEY AT ZION CANYON BREW PUB 6–9 p.m. Free. Mythic Valley is a driven indie-folk project with an eclectic background: The project finds its core within the neo-Americana genre. Zion Canyon Brew Pub, 95 Zion Park Blvd., Springdale.

Fri, June 29

NICK WHITESIDES AT PEEKABOO KITCHEN 8 p.m. Free. Nick Whitesides is a singer/songwriter from Ogden. 233 W. Center St., Kanab.


Sat, June 30

FREDONIA'S KILLER WHALES SWIM TEAM COMPETITION 8 a.m. Fredonia pool, 20 N 200 E,

WIRELEFANT AT ZION CANYON BREW PUB 6-9 p.m. Free. Wirelefant is an alternative rock band formed in Southern Utah. 95 Zion Park Blvd., Springdale.

NICK WHITESIDES AT JUNIPER RIDGE RESTAURANT **& SALOON** 7 p.m. Nick Whitesides is a singer/songwriter from Ogden. 2631 US-89A, Fredonia, Arizona.

Market Snacks & Drinks Propane • 50¢ fountain drink refills (up to 32 oz) ECLECTIC + SOUTHWEST + CUISINE <u>Thursday special:</u> **DISTINCTIVE DESSERTS & DRINKS** Hotdogs, small chips, & fountain drink for just \$2.50! 1593 Zion Park Blvd • Springdale • 435-772-3677



OPEN FOR DINNER + 5 TO 11PM + 7 DAYS 1212 ZION PARK BLVD, SPRINGDALE 435-772-3498 + BITANDSPUR.COM



25% discount for residents of Kane, Iron, and Washington Counties. (subject to availability, weekdays only)



838 Zion Park Blvd. • Springdale, UT • 800 yards from Zion's south entrance 435-772-3233 · PioneerLodge.com

FREE BREAKFAST AND WIFI



FRIDAY YOUTH RODEO AT KANEPLEX ARENA @ 6PM **TEAM ROPE SORTING AT KANEPLEX ARENA @ 7:30PM**

SATURDAY TEAM ROPING AT KANEPLEX ARENA @ 10:00AM **RANCH RODEO AT KANEPLEX ARENA @ 7:00PM**

WWW.JACOBHAMBLINDAYS.COM • JOHN REESE (435)689-0802 • FROM KANAB KANEPLEX ARENA IS LOCATED SOUTH OF THE KANAB AIRPORT, JUST BEFORE THE KANE CO. SHERIFF'S OFFICE.


Zion Area Annual Events Calendar

Taking place over 3 days, pilots take flight each morning and February **Balloons & Tunes Roundup** bands compete for title of Battle of the Bands. Vendors throughout the weekend for one-of-a-kind crafts, food, and more March **Little Hollywood Shootout** Features two competitive divisions appealing to a broad range of filmmake ompetitors have two days to complete their film entries. March St. Patrick's Day Celebration Enjoy a green-themed day starting with the annual St. Patrick's Followed by food, games and fun at the Bit and Spur. Day parade. April Annual Earth Day Celebration Join the Springdale community in a day of education about our Enjoy food, art, solar-powered music and important environmental demonstration Kanab Earth Day Celebration Local groups present activites and special events throughout the April community celebrating our Earth. April Arbor Day Join the students of Springdale Elementary in a celebration of being a Tree City USA. Help to celebrate trees by planting your very own. Symphony of the Canyons April Symphony of the Canyons is sharing the joy of music with d visitors to our beautiful region of the United States reside Kanab Outdoor Market May-Oct. Nursery stock, baked goods, local artistry, jewelry, crafts and goods, free bounce house and balloons for the kids. May Kanab 10K A beautiful course sanctioned by USA Track and Field along Hwy 89 from Moqui Cave to the Kanab City Park. **Amazina Earthfest** Southern Utah's festival of learning, arts, and outdoor adventure May June Jacob Hamblin Days Festival A fun festival to celebrate the pioneer and Western heritage of Kanab and Kane County June-Oct. **DSU Summer Concert Series** Enjoy a variety of live performances by bands, orchestras and solo artists. Located at the O.C. Tanner Amphitheater, just outside of Zion National Park. Maynard Dixon Country Campout A 5-day gathering of artists and art lovers insterested in the June history of Western art and current Western painting. July Kanab 4th of July Celebration Celebrate the nation's Independence Day small-town style in the of Kanab, Utah! Parade, vendors, entertainment and festivities throughout the day into the evening. charm Springdale 4th of July Celebration Celebrate Independence Day with the Springdale community. July Kick of with a parade followed by a barbecue, live music and activities for the whole family to enjoy July **Duck Creek Days** There will be vendor booths, a live band each night, activites and crafts for kids, blood drive, a duck derby and of course the Chili Cook-Off. 24th of July Celebration July Celebrate the state of Utah with a pioneer dinner. Get ready for the fourth annual Kabob-a-Qu **Pioneer Day Celebration** Games, Dutch oven dinner at the park and a great costume July parade celebrating pioneer heritage August Symphony at the Grand Canyon Symphony of the Canyons performs on the patio at the North Rim Lodge. Bring a picnic dinner and listen as the sun sets over the Grand Canyon. Kane County Fair Offering many wonderful events for the whole family. Most of the August events are free so dont miss out Kanab's celebration of film, music, poetry, and Western heritage. August Western Legends Round-up September Big Water Dinosaur Festival Celebrating past and present dinosaur discoveries in the Grand Staircase Escalante National Monument September Demolition Derby Cars, trucks and "figure 8s" with up to 18 cars demolition derby events for the entire family, including the Power Wheels Derby for kids and the wife-carrying contest! September Carmel Mtn. Music and Art Festival and Car Show Check out fancy cars and enjoy live entertainment, vendors, food and kid-friendly activites September Glendale Heritage Apple Festival The Glendale Heritage Apple Festival was started to celebrate Pioneer Heritage and the many talents that are in this small town. September Duck Creek End of Summer Bash 6 p.m. to 9 p.m. at the Duck on In Saloon in Duck Creek Village. Come spend your Labor Day Weekend in Duck Creek enjoying live music. September Zion Canyon Music Festival Enjoy the beautiful fall season in Zion as the canyon is filled with music. The Zion Canyon Music Festival features music, art and an exquisite backdrop. Art, food, live music and poetry, dancing, wagon rides, **Red Rocktoberfest** October photography, games and activities for the kids, all on the main drag in Kanab. German food and activities. October Zion Rocktoberfest Celebrate the start of fall in Zion mixed with traditional Oktoberfest aspects. The event will feature live rock and folk music and many other activities. Zion Joy to the World Enjoy a wonderland of events in a weekend celebrating winter. Nov.-Dec. Be a part of a community tree lighting, craft fairs, musical events and the fourth annual Light Parade. November Butch Cassidy 10K Run This 10K/5K scenic race brings together community, and not just with running. Stay after for some Grafton fun vhat is promised to be a party. Taking place in Kanab on Thanksgiving morning, bring the whole November K-town Turkey Trot 5K family for this early morning fun run/walk to make room for that delicious turkey dinner later in the day! November Plein Air Art Invitational Be a part of a week of lectures and demonstrations from some of the finest plein air artists in the country. Enjoy painting sales, exhibits and workshops. November Christmas Light Parade and Festival An annual light parade on the Saturday after Thanksgiving. Gourmet s'mores school held on Main Street followed by music, caroling, hot cocoa and a wishing lantern launch. November Zion Canyon Arts and Crafts Fair Visit Zion for the 26th annual arts and crafts fair put on by Z-Arts. Spend the weekend touring the different vendors and craft booths. December Windsor Castle by Night Held at historic Pipe Springs National Monument, the Castle by Night is an opportunity to enjoy a historic recreation of an 1860's early settlement by candlelight and music. December Z-Arts Gala Dress up for a night of food, dancing, mingling and an art auction. This annual gala is hosted by Z-Arts and is open to the public.

260 East 300 South Kanab, Utah 435-644-5877



See many more events at ZionGuide.com.





FRESH DELI • MEATS • PRODUCE • BAKERY VEGETARIAN & GLUTEN FREE FOODS CAMPING GEAR & SUPPLIES • SOUVENIRS FLORAL • ATM • RED BOX • STAMPS *TRY OUR SMOKED RIBS!*



Bring your receipts over \$50 to HONEY'S FUEL CENTER for a discount on your fuel

Visit Honey's Marketplace on Facebook for the latest deals and at www.honeysmarketplace.com



OPEN 7 DAYS • 7am - 9pm 897 Zion Park Blvd • Springdale, UT 435-772-0115 • PortersSmokehouse.com




Zion Canyon Shuttle & Parking Info


PARKING & SHUTTLE INFO

There is parking throughout Springdale. As of early 2018 most of the parking alongside Zion Park Blvd/Mt Carmel Highway is extremely limited. It is recommended you park in Springdale and ride through town to the dropoff at the park entrance. By doing so you will avoid the bumper-to-bumper lines that often happen during peak days and times, and that can extend well into town. There is paid parking on Lion Blvd, behind Whiptail Grill, and also a lot about one city block from the south entrance to the park. Other free and paid parking is coming online in 2018, watch for signs.

The average wait for a shuttle bus in Springdale is fifteen minutes or less. The wait is longer in the morning and evening, but shorter during peak hours. The shuttle schedule is subject to change. Please check at the shuttle stops and online at ZionGuide.com current information.

2018 ZION SHUTTLE SCHEDULE		
Mar 10-May 12 May 13-Sep 30 Oct 1-Oct 28 Oct 29-Nov 10		
Zion Canyon Shuttle First Bus from Zion Canyon Visitor Center7:00 am		
Last Bus to Springdale Shuttle from Temple of SinawavaNo service from Zion Lodge		
Last Bus from Zion Canyon Visitor Center7:30 pm		
Springdale Shuttle First Bus from Majestic View Lodge		
Last Bus to Zion Canyon Shuttle from Majestic View LodgeNo service 9:15 pm		
Last Bus from Zion Canyon Villiage		





Extensive Collection of Authentic Native American Art from the Southwest

Jewelry Pottery **Fetishes** Rugs (Navajo & Zapotec) Katsinam (Kachinas)

Baskets Sculpture Dreamcatchers Paintings Sandpainti





From dirt to slickrock, flowy to technical, we're experts in rides for every age, interest, and ability.

> We'll outfit you. We'll e you. We'll guide you.



HALF, FULL, AND MULTI-DAY RENTALS **CANYON BIKES • MOUNTAIN BIKES • ROAD/TOURING BIKES KIDS BIKES • E-BIKES • DEMOS** SHUTTLES • GUIDED TRIPS • GEAR • REPAIRS • SALES

868 ZION PARK BLVD (behind the Pizza Noodle in Springdale) 435.772.0400 • www.zioncycles.com Free parking (as available) with full-day rental!





291 Zion Park Blvd. Springdale, Utah (435) 772-3353 • www.TribalArtsZion.com

Southern Utah's Coffee Roaster ...and So Much More!



Mon-Sat: 6:30a - 9p ~ Sun 7a - 9p ~ 435-635-7625

394 S. State St. ~ La Verkin,UT

Halfway between St. George and Zion • Sustainably grown, artisan-roasted coffees • Wholesome baked goods • Sandwiches • Utah microbrews • Whole fruit smoothies

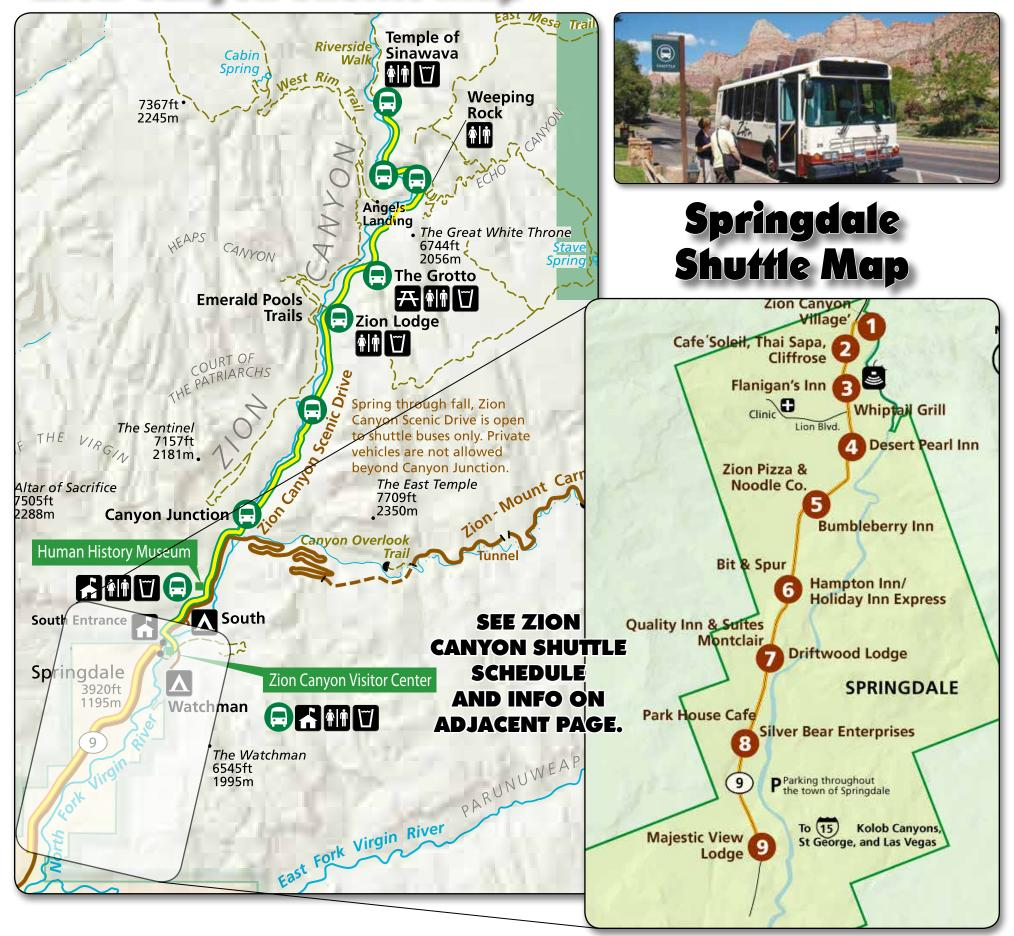
Drive-thru: Open 7 Days ~ 6a - 7p


510 N. Main ~ La Verkin,UT Located at SR-9 & Main ~ Across from Best Western

Sustainably grown, artisan-roasted coffees • Wholesome baked goods
• Whole fruit smoothies • Italian Sodas • Homemade popcicles



Zion Canyon Shuffle Map





Zion National Park Lodge is the only "IN THE PARK" Lodge

> Lodging ~ Dining ~ Gifts **Full Services Open Year Round**

435-772-7700 ~ Zionlodge.com





MeMe's

- Crepes
- Burgers
- Salads
- Beer & Wine

Open 7 Days ~ 7 am to 10 pm 975 Zion Park Blvd, Springdale UT@tripadvisor MemesCafeZion.com

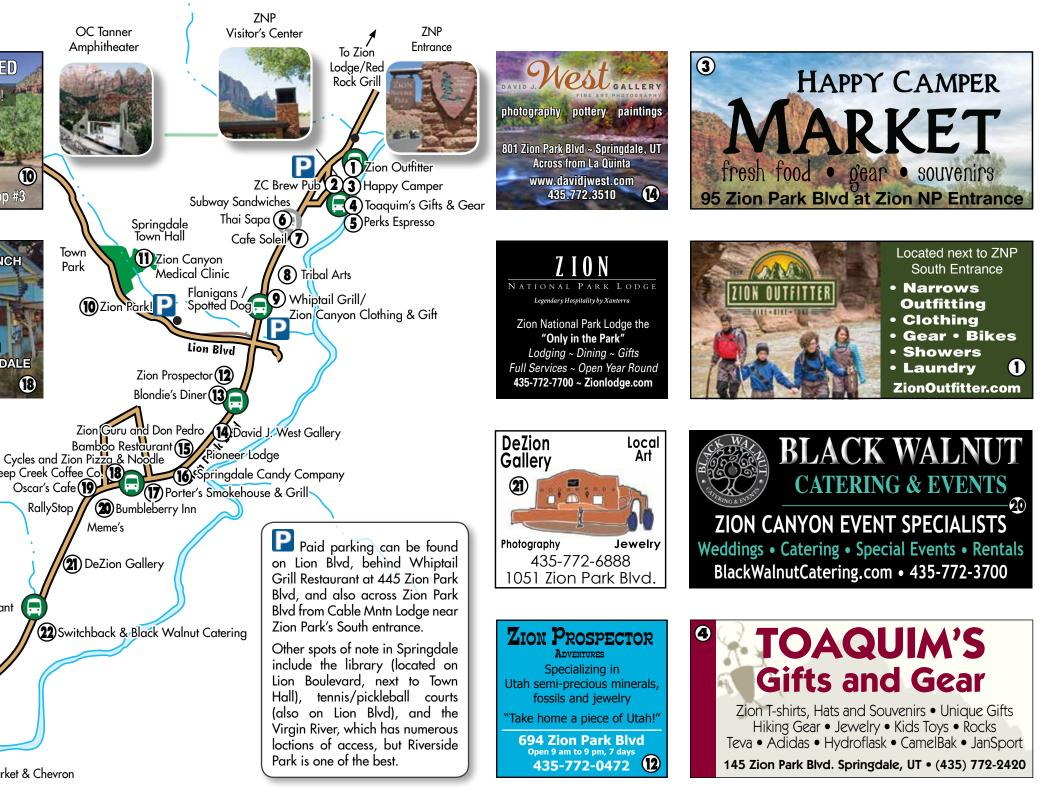
Springdale Utah Town Map



Bumbleberry Inn • Book today at www.bumbleberry.com 97 Bumbleberry Lane Springdale, UT 84767 • (435) 772-3224


Customers don't have to order food each time they buy another drink. The beer sold in grocery stores and gas stations, and tap beer is a bit weaker in Utah, limited to 3.2% alcohol content by weight (4.0% by volume), about 0.5% less than a typical American domestic beer. You can buy full-strength beer, along with liquor and wine, in a state-operated liquor store. Please remember to tip your servers and drink responsibly! The Utah State Liquor Store in Springdale is located inside the Switchback.

e **'18 · Page 11**



Zion Canyon Clinic **Extensive** Collection of Authentic Native Tribal X-Ray • Lab American art from Arts umbleberry Inn IN the Southwest TLDCA: Limited Pharmacy **Gift Shop** RESTAURANT WHELETES Sumbleberry Lane 291 Zion Park Blvd. Springdale, Utah GIFT SHOP (8) dale, UT 84767 435-772-3226 IN THEATRE 35) 772-3224 (435) 772-3353 • www.TribalArtsZion.com Ð 20

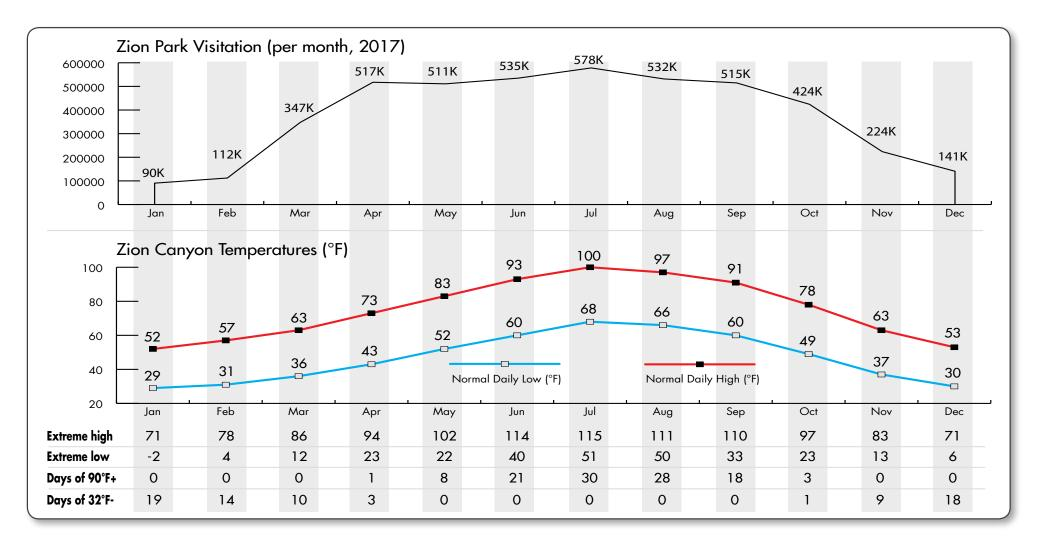






ST. GEORGE BOULEVARD: 615 E. St. George Blvd. (In the Rite Aid parking lot) SUNSET LOCATION: 1515 W. Sunset Blvd. WASHINGTON LOCATION: 520 W. Telegraph St HURRICANE LOCATION: 1065 W. State St. (In the Stout Home Furnishings parking lot) SPRINGDALE LOCATION: In the Cable Mountain Lodge

948 ZION PARK BLVD ~ SPRINGDALE **OPEN DAILY 7AM - 9PM** SEE MENU AT OSCARSCAFE.COM



BLACKSMITH

You have seen it done on TV, your grand-dad used to do it, now it's your turn...come play with fire!

Experience a hands-on introduction to the age-old craft of blacksmithing. Forge lasting memories as you forge your own keepsake project. Great fun for families, small groups, couples and individuals.

Taste of Fire 6-7pmFlirt with Fire 7-9:30pmDaytime classes too!Space is limited, book now.

BLACKSMITHADVENTURES.COM 3 MILES SOUTH OF KANAB, UT ON HWY 89A





THE BARGWRANGLERS IN KANABUTAH

Nightly Shows: Monday - Saturday



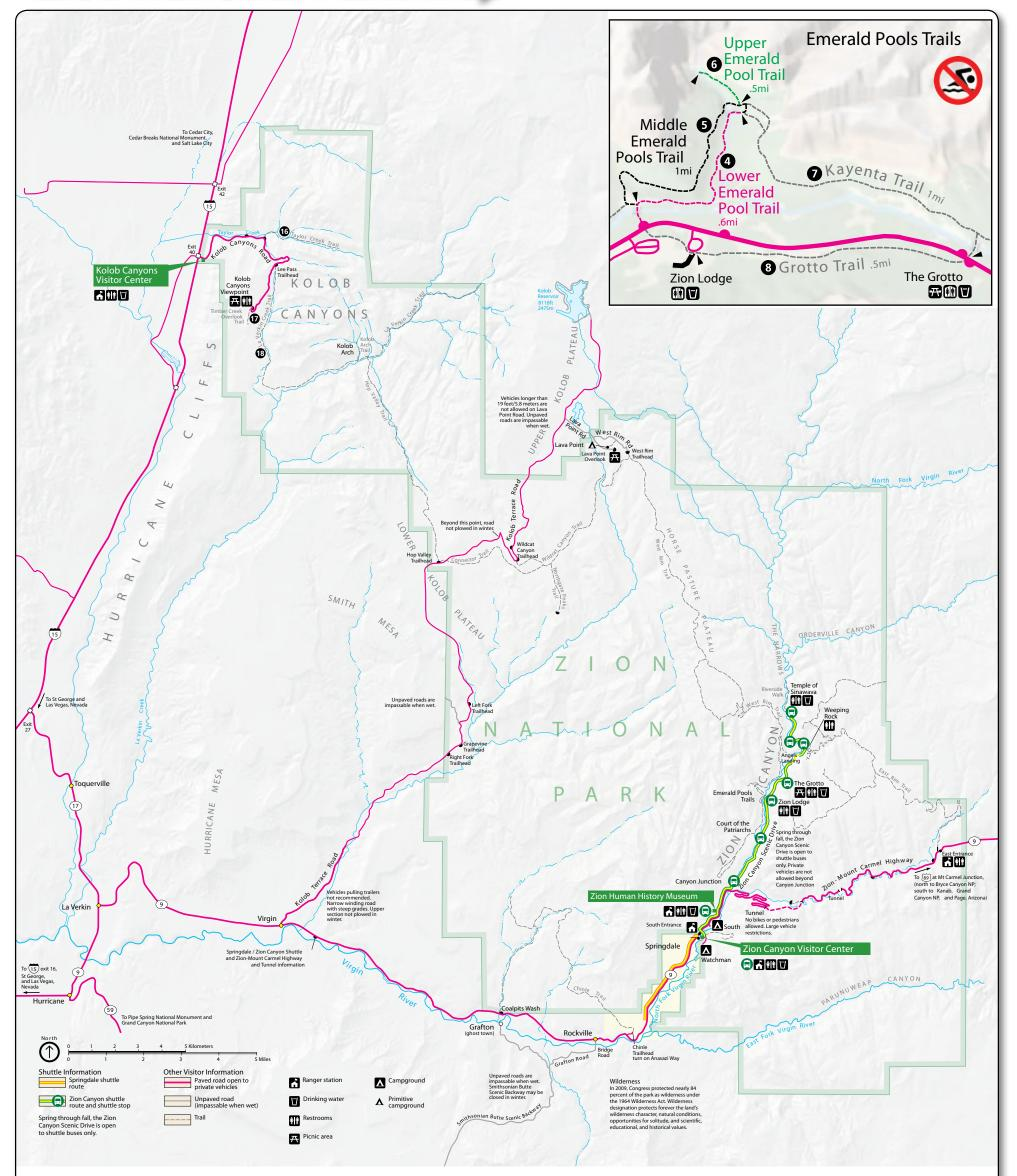
Shows Start At 8pm Doors Open At 7:30

General Admission Concessions Available Gift Shop Opens At 9am


Use Zion Guide Promo Code "zionguide" for a \$3 discount.

WWW.THEREDSTONETHEATER.COM 29 W CENTER ST, KANAB UTAH

Zion National Park Map



Looking for more maps? You're in luck! In this issue are town maps for Springdale & Kanab, Utah as well as a map to the greater southern Utah area. See contents on page 2 for locations.



435.772.3303 • 1458 ZION PK BLVD, SPRINGDALE UT

385 W. State St. • Orderville, UT • 435-648-2747

Popular Zion Hikes

Warning: These hikes are *very* popular and often overcrowded. While they are well worth doing, expect them to be a little congested.

If you are feeling up to some of the more difficult hikes, try some of these popular hikes

Angels Landing via West Rim Trail

Possibly the most popular hike in Zion, Angels Landing takes around four hours to complete and covers just under 5 1/2 miles. As you work your way up the 1,488-foot change in elevation, you'll want to look out for long drop-offs. This hike is not for young children or people with a fear of heights. Be sure to enjoy, but be careful along the last section of the hike, which is a steep, narrow ridge to the summit. The hike starts at The Grotto.

Hidden Canyon Trail

The Hidden Canyon Trail follows along

a cliff face to the mouth of a narrow canyon. Look out for long drop-offs during the 850foot change in elevation. The hike should take around three hours and is just under 2 1/2 miles. You'll find the trailhead at Weeping Rock.

Observation Point via East Rim Trail

This hike climbs through Echo Canyon to a viewpoint of Zion Canyon and offers access to Cable Mountain, Deertrap, and East Mesa trails. Plan for at least half of a day as this hike takes around five hours to complete and stretches over 8 miles. The 2,148-foot change in elevation from start to finish has long drop-offs, so be careful. Like Hidden Canyon Trail, this hike starts at Weeping Rock.

The Narrows via Riverside Walk

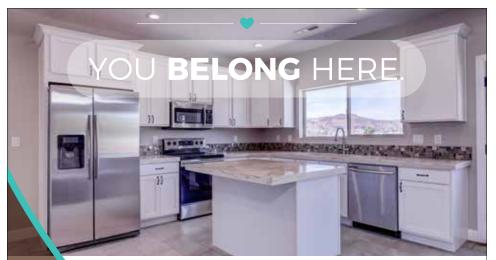
A full-day hike at 8 hours, the Narrows can pose extra dangers depending on the weather. High water levels can prevent

Best Western East Zion Thunderbird Lodge



Zion Park 12 miles (19km) • Bryce Canyon 60 miles (96km) • Grand Canyon 85 miles (136km)

Junction of Scenic Byways: US-89 & SR-9 East Zion Mt. Carmel Junction, Utah 1-888-848-6358



access to the Narrows, so be sure to check with the visitor center before beginning this 9 1/2-mile hike. You'll start this hike at Temple of Sinawava.

Kolob Arch via La Verkin Creek Trail

Getting to Kolob Arch via the La Verkin Creek Trail follows Timber and La Verkin creeks and connects to the trail to Kolob Arch, one of the world's largest freestanding arches. A full-day hike, it will take around 8 hours to finish the 14-fourteen mile trip. This hike starts at Kolob Canyons Road.

If you are looking for something more *moderate*, try some of these mid-range hikes. Watchman Trial

Starting at the Zion Canyon Visitor Center, this hike takes about two hours and covers just under

3 miles. The 368foot elevation has some minor dropoffs and ends at a view point for Tower of the Virgin, lower Zion Canyon, and Springdale.

Middle Pools Emerald Trail

A two-hour hike, Middle Emerald Pools has long drop-offs.

The unpaved trail to the Middle Emerald Pools has loose sand and slippery rocks. You'll cover two miles in 2 hours over the course of a 150-foot elevation gain. The hike starts at Zion Lodge.

Upper Emerald Pool Trail

Starting at Zion Lodge, this is a shorter trail covering one mile in about an hour. You will rise 200-feet in elevation, and there are minor drop-offs.

Kayenta Trail

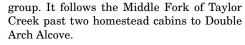
This two-hour hike starts at the Grotto and goes for two miles. You'll gain 150 feet in elevation, and the trail does have long dropoffs. This unpaved climb connects the Grotto to the Emerald Pools trails.

Canyon Overlook Trail

Starting at Zion-Mt. Carmel Highway, this one-hour hike provides a 163-foot gain in elevation over the course of a mile. This rocky and uneven trail ends at a viewpoint for Pine Creek Canyon and lower Zion Canyon. While this trail is mostly fenced, there are long drop-offs.

Taylor Creek Trail

You'll begin this five-mile hike at Kolob Canyons Road. It should take around 4 hours to complete and provides a 450-foot gain in elevation. Larger groups may need to split up, as this hike limits 12 people to a



Timber Creek Overlook Trail

A quick hike, the Timber Creek Overlook Trail covers just one mile and 100 feet in elevation gain. It can be done in about 30 minutes. The trail follows a ridge to a small peak with views of Timber Creek, Kolob Terrace, and Pine Valley Mountains.

Those looking for something less strenuous should check out these easy hikes. **Pa'rus Trail**

Starting at the Zion Canyon Visitor Center, this two-hour hike covers 3 1/2 miles and rises 50 feet in elevation. A paved trail that follows the Virgin River from the South Campground to Canyon Junction, Pa'rus

Trail is wheelchair accessible and is open to both bicycles and dogs.

Archeology Trail

Also starting at the Zion Canyon Visitor Center, this short half-hour hike covers just under half a mile and rises 80 feet in elevation, making it a short but steep trail. This

trail offers trailside exhibits and views of several prehistoric buildings.

Lower Emerald Pool Trail

This paved trail leads to the Lower Emerald Pool and waterfalls. It also connects to the Middle Emerald Pools Trail. It should take about an hour and covers just over one mile with 69 feet in elevation gain.

Grotto Trail

Starting at Zion Lodge or the Grotto, this trail connects the two locations and can be combined with the Middle Emerald Pools and Kayenta trails to create a 2 1/2-mile loop. The non-loop version should take about 30 minutes and rises 35 feet over one mile.

Weeping Rock Trail

A short but steep hike, the Weeping Rock Trail offers trailside exhibits. This paved trail ends at a rock alcove with dripping springs. It rises 98 feet over just under a half mile. It can be completed in about 30 minutes.

Riverside Walk

Starting at Temple of Sinawava, this 1 1/2-hour hike cover just over two miles and rises 57 feet in elevation. While it is wheelchair accessable, there are minor dropoffs. The trail, which is paved, offers trailside exhibits as it follows the Virgin Rivet along the bottom of a narrow canyon.





Available Now! 4 bedroom, 3 bath new homes in Kanab, starting at \$275,000!

KAREN

LOVE WHERE YOU LIVE. LOVE KANAB.

REALTOR® ADOBE REALTY

KARENLOVESKANAB@GMAIL.COM | cell/text: 435.689.1414

Fresh Coffee & Espresso Drinks Baked goods made from scratch • Quality Fresh Ingredients Breakfast and Lunch Sandwiches Featuring New York Style Homemade Bagels

4 East Center Kanab, Utah • (435) 644-8191

Chinle Trail

By Greta Hyland

Chinle Trail is an off-the-beaten-path trail located in the lower elevation west desert wilderness area, offering wide vistas, desert landscapes, and a reprieve from the more touristy trails in the park. Though it's a long trail, it's a mellow hike that can be cut off whenever you feel like turning around. It's a great hike with kids because it's not treacherous, slippery, or steep. Avoid it after snow or rain as it will be muddy.

The Chinle Trailhead starts outside of Zion, south of Springdale. If you are coming from St. George, the turn is about a block before you hit the apple orchard and stand as you leave Rockville off of State Route 9. There is a parking area off the right of Anasazi Way near the Anasazi Plateau housing

development. If you hit houses, you missed it. And yes, the trail starts below the housing development and takes you right through it. Don't worry though, it doesn't last long.

Shortly after you get through the housing development, you will hit a sign letting you know you are entering the Zion Wilderness. At this point,

you can breathe a sigh of relief, because you have gotten away from civilization to enjoy nature, and chances are that you won't see another soul until you return to your car.

Northgate Peaks

By Don Gilman

The Northgate Peaks trail in the Kolob Terrace section of Zion National Park is an amazing trail with spectacular views. The trail itself is nearly flat, making it a perfect hike for families.

To reach the Northgate Peaks trailhead, take State Route 9 to the town of Virgin. Turn left onto Kolob Terrace Road. Drive for 15.7 miles through increasingly spectacular country until the short spur road (on the right) for the Wildcat Trailhead is reached. Drive a few hundred feet to the large parking area.

The trail heads east across grassy plains and stands of Ponderosa Pine with dynamite views of the towering Pine Valley Peak to the west. Soon the trail will be fully in the forest with limited views. After 0.9 miles, the junction with the Hop Valley trail is reached. Continue east, and 0.1 miles further, the junction with the Northgate Peaks Trail is reached. Head south on this trail for another 1.1 miles until the end of the official trail is reached at a rocky basalt bluff with epic views of the Northgate Peaks to the east and west and of North Guardian Angel to the south.

For families with young children, this makes an excellent turnaround spot. Gifford Canyon

Less-Traveled Zion Hikes

By Bo Beck

Gifford Canyon offers a nice stroll through a sandy wash and is very charming when water is running. This hike is nearly 3 miles long and will take about 2 hours to finish.

To start this hike, park in the lot located immediately east of the Zion/Mt. Carmel Tunnel. The trail begins at the backside of the restrooms at the back of the parking lot. There will be a steep, sandy path to climb down before you enter Pine Creek slot. Follow the path upstream for almost 75 feet, and look for a 15-foot wall of slickrock. You can scramble up the rock or look for the beaten path on the backside of the rock.

On top of this wall is a narrow dirt path that is crowded by rock and vegetation. It winds around the mountain to a dead end with a beautiful view of the mountain where

the Canyon Overlook Trail is located, opposite is Gifford Canyon.

The path will lead past stone bridge and to another minor slickrock climb. At the end of the canyon, there is a circle of cliffs preventing further exploration without climbing up the sandstone.

Many Pools

By Candice Reed

The route is moderate with a gentle uphill climb to an alcove, but plan for a strenuous hike if you continue to the East Rim.

The route begins right off the highway. Drive to the pullout near the second drainage on the north side of the State Route 9, about 0.8 miles after the smaller tunnel. Walk carefully along the road about 150 yards and drop down into a sandy bowl on the north side of SR-9. There is a trail for a short distance, and then the sand turns into large flat stones that you can pick and choose to walk on, depending on your sense of balance. A short distance off the road, filled pools carved into the rocks appear. Ponderosa Pines and Juniper trees twisted by the wind are a good backdrop to the reds and whites ribboned through the rocks.

Hidden Canyon

By Bo Beck and Tanya Milligan

Hidden Canyon features steep ascents, narrow foot paths, and switchbacks on a narrow cliffside with exposure at high elevations. Some parts have chains to use for assistance. Be cautious near slippery sandstone areas with steep dropoffs. Expect full sun in most places after the early morning. Once you are into the canyon, it is shady and surprisingly cool.

This impressive 2.2-mile roundtrip hike begins at the same busy trailhead as Weeping Rock, Observation Point, and the East Rim. Begin at the Weeping Rock Trailhead, which quickly splits to the left. The trail you want to follow bears right toward the East Rim, Observation Point, and Hidden Canyon. Watch for a sign that indicates the direction to Hidden Canyon.

A well-traveled path takes trekkers between sheer sandstone walls rising up hundreds of feet, made up by some of Zion's most famous landmarks: Cable Mountain and the Great White Throne. Once beyond the end of the actual trail and into the slot canyon, look for small sandstone caves and a 20-foot long arch. Be careful to only explore as far as you know is safe for you! Few should ever venture past the freestanding arch.

Sandstone pools at the end of this hike are a favorite spot of the delightful and boisterous canyon tree frogs. Look for the tiny gray creatures near the water, and listen for their loud trilling. Past the pools is the end of the Hidden Canyon Trail.

Overlook Trail


By Charlotte Emett


The Overlook Trail is a short, beautiful hike located on the east side of Zion National Park, just outside the Mt. Carmel tunnel. The hike is about one mile roundtrip, and it usually takes people about an hour. It is definitely one of the easier hikes in Zion, but it's still considered a moderate-level hike due to a few exposed areas and sandstone pathways, which can be slippery.

The Overlook trailhead lies right outside of the Mt. Carmel tunnel by the ranger booth. Exit the tunnel too quickly and you'll miss it.

It begins with a staircase carved out of the sandstone that leads up and away from the road. Soon, you'll be walking along the side of the mountain and looking down into a thin crevice known as Pine Creek Canyon. At about halfway, you'll walk across a bridge that wraps around a corner and leads to an area of recessed rock wet with the moisture that caused it to erode and be filled with ferns growing out of the sandstone.








5.5 miles North of Kanab, Utah on Hwy-89 • 435-644-8525





AFARI **Coyote Buttes** The Wave White Pocket

KANAB

UTAH

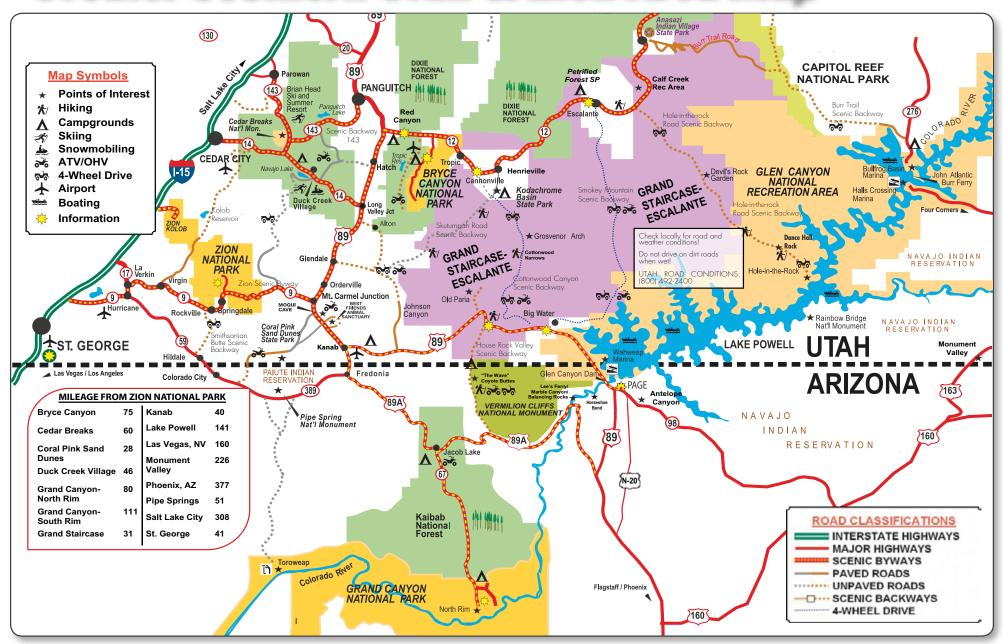
- 16 Different Daytours
- 4x4 Adventure
- Guided Photo Hikes
- No Crowds
- All Ages/Abilities
- Child Rate 50%

Easy Slot Canyons Toroweap-GC **G**rand Staircase

EST 2001

435-644-5506 dreamlandtours.net

Greater Southern Utah & Zion Area Map



This month in Kanab!

4TH OF JULY CELEBRATION! Best small town July 4th celebration in America!

The day starts off at 6am and the fun continues until midnight!

Color Run/Walk, Hot Breakfast, Parade on Center Street, Park Fair with food, games and crafts booths, Indian Taco lunch, Entertainment, Pulled-pork dinner, Live band, Fireworks Show, Dance in the park following Fireworks show.

For information on the event, contact Kane County Events/ Volunteer Center. (435) 644-3696

> Kanab City welcomes you! Visit kanab.utah.gov



The Kanab Heritage House is a glimpse into the history of Kanab and it's people. Free guided tours Monday-Saturday.


Historic demostrations and events are scheduled throughout the year.

Please visit kanabheritagehouse.com for a complete list of hours and events. 115 S Main St., Kanab, UT

You're in Maynard Dixon Country



UTAH



Southern Utah State & National Parks

ANASAZI STATE PARK MUSEUM - This ancient Indian village in the heart of Utah's canyon country was one of the largest Anasazi communities west of the Colorado River. The site is believed to have been occupied from A.D. 1050 to 1200. The village remains largely unexcavated, but many artifacts have been uncovered and are on display in the newly remodeled museum. Anasazi State Park is in the picturesque town of Boulder on State Route 12. Group and individual picnic areas are available. There is no camping. (435) 335-7308.

BAKER - Baker Reservoir is a small lake on the Santa Clara River four miles north of Veyo on Utah State Route 18. It is a 63-acre lake with an average depth of about 20 feet. Many people come to the reservoir to camp at one of its 10 campsites and to fish. The reservoir is stocked with rainbow trout and contains brown trout, green sunfish, crayfish, redside shiner, and mountain sucker. It has picnic areas and wault toilets. There is a fee for visiting the reservoir and no boat ramp.

BRYCE CANYON - Bryce Canyon National Park is a scientist's laboratory and a child's playground. Because Bryce transcends 2,000 feet of elevation, the park exists in three distinct climatic zones: spruce/fir forest, ponderosa pine forest and pinion pine/juniper forest. This diversity of habitat provides for high biodiversity. Here at Bryce, you can enjoy over 100 species of birds, dozens of mammals, and more than a thousand plant species. (435) 834-5322.

CEDAR BREAKS - Sitting at over 10,000 feet and looking down into a half-mile deep geologic amphitheater. Come wander among timeless bristlecone pines, stand in lush meadows of wildflowers, ponder crystal-clear night skies and experience the richness of our subalpine forest. Just four miles off Utah Highway 148, you'll find the Cedar Breaks National Monument parking lot.

CORAL PINK SAND DUNES - At an elevation of 6,000 feet and 12 paved miles off U.S. Highway 89 near Kanab, this park provides a fantastic setting for camping, hiking, OHV riding or just playing in the sand. A 265-acre conservation area prohibits motorized vehicles in order to protect the Coral Pink beetle (found nowhere else in the world) and its habitat. The mule deer, jackrabbit, kit fox, coyote, and many small rodents also make the park their home. (435) 648-2800.

DEAD HORSE POINT - Dead Horse Point State Park is perhaps Utah's most spectacular state park. Dead Horse Point is a promontory of stone surrounded by steep cliffs near Moab. The overlook at Dead Horse Point is 6,000 feet above sea level. Two-thousand feet below, the Colorado River winds its way from the continental divide in Colorado to the Gulf of California, a distance of 1,400 miles. (435) 259-2614.

DINOSAUR TRACKS - The St. George Dinosaur Discovery Site at Johnson Farm is home to exceptionally well-preserved dinosaur tracks, some displaying skin impressions. These tracks, along with hundreds of fossil fish, plants, rare dinosaur remains, invertebrates' traces, and important sedimentary structures, show evidence that this site was produced along the western edge of a large, Early Jurassic (age between 195-198 million years ago) freshwater lake. (435) 574-3466.

ENTERPRISE - There are two reservoirs in the Bull Valley Mountains 10 miles southwest of the town of Enterprise. The main one is Upper Enterprise Reservoir, about 250 acres with an average depth of about 50 feet, while Lower Enterprise Reservoir is 79 acres. Many come to the reservoir to camp, fish hike, and boat. The Honeycomb Campground is situated between both lakes and has 21 campsites and flush toilets. There is a boat ramp on Upper Enterprise Reservoir. Fishermen will find rainbow trout and smallmouth bass here. Fees are charged.

FOUR CORNERS - The Four Corners is the only place in the U.S. where four states come together at one place: Arizona, New Mexico, Utah and Colorado. Here, a person can put each of their hands and feet in four states at the same time. The unique landmark is on Navajo Nation land and is open for visits from the public. West of U.S. Highway 160, 40 miles southwest of Cortez, Colo. (928) 871-6436.

GRAND CANYON - A World Heritage Site encompassing 1,218,375 acres on the Colorado Plateau in northwestern Arizona. The land is semi-arid and consists of raised plateaus and structural basins typical of the southwestern United States. (928) 638-7888.

GRAND STAIRCASE-ESCALANTE NATIONAL MONUMENT - Nearly 1.9 million acres of America's public lands and located between Bryce Canyon and Glen Canyon Recreational Areas. From its namesake Grand Staircase of cliffs and terraces across the rugged Kaiparowits Plateau to the beauty of the Escalante River Canyons, the Monument's size, resources, and isolated location provide amazing opportunities.

GUNLOCK - In scenic red rock country, 15 miles northwest of St. George, lies the 240-acre Gunlock State Park and Reservoir where year-round boating, water sports, and quality fishing for bass and catfish attract visitors. Facilities include boat launching ramp and pit privies. (435) 628-2255.

LAKE MEAD - Lake Mead National Recreation Area offers a wealth of things to do and places to go year-round. Its huge lakes cater to boaters, swimmers,

YOUR HOMETOWN

REALTY

REALTY

Call 435-644-8000

Visit www.KanabRealty.net

f @kanabrealty

WHAT MOVES YOU?

Views?Designer Kitchens?

Spacious Rooms

• Storage?

Outdoor Space?

Whether buying or selling, let us

help you with what moves you!

"Quality personal service with

integrity and expertise."

KANA

sunbathers and fishermen, while its desert rewards hikers, wildlife photographers, and roadside sightseers. It is also home to thousands of desert plants and animals adapted to survive in an extreme place where rain is scarce and temperatures soar. (702) 293-8990.

LAKE POWELL - In Glen Canyon National Recreation Area is one of the world's great places for houseboating! The 186-mile-long lake offers sandy beaches, cool blue water, and exceptional red-rock scenery. It is excellent for boating, skiing, kayaking, and fishing. Boat or hike to Rainbow Bridge, or explore any of its many canyons or sand dunes. (928) 608-6200.

PINE VALLEY - Pine Valley Reservoir is a beautiful place for fishermen to fish brook trout and rainbow trout. The reservoir is near the Pine Valley Recreation Complex, which has over 150 campsites with picnic and restroom facilities. This area is greener than most other parts of southwestern Utah with pine and pinion trees, and many come to enjoy camping and hiking. It is west of the town of Central. (435) 652-3100.

QUAIL LAKE - Quail Creek State Park provides excellent year-round camping, picnicking, boating, and trout and bass fishing in sunny southwest Utah. The park is three miles east of the Interstate 15 Hurricane exit on Utah State Route 9. Facilities include 23 campsites, modern restrooms, a fish cleaning station, and two covered group-use pavilions. (435) 879-2378. **SAND HOLLOW** - Looking to fish? Swim? Ride your ATV in the sand? Do all that and more at Sand Hollow State Park, located between St. George and Hurricane. Bring your boat, a picnic, and some fishing gear for a fun day on the reservoir, or watch the kids swim while you relax on the beach. Load up your RV or tent and settle in for a nice campout, or ride your ATV in the dunes of Sand Mountain. (435) 680-0715.

SNOW CANYON - Named after early Utah leaders Lorenzo and Erastus Snow, Snow Canyon State Park begins just outside of Ivins and stretches northward. Spectacular scenery includes towering red and white sandstone cliffs, black lava formations, and even a waterfall that appears during heavy rain. Snow Canyon offers 16 miles of hiking trails, beautiful sand dunes, technical rock climbing sites, horseback riding, yearround camping, nature studies, and wildlife viewing. This park is a favorite for locals and visitors alike. (435) 628-2255.


ZION - With breathtaking views, numerous hiking attractions of all difficulty levels and some of the most spectacular scenery on earth, Zion National Park and its surrounding areas attract thousands of visitors every year. This natural wonder is not only a mecca of recreational activity, but Zion and nearby Springdale host numerous cultural activities, as well. There's something for everyone in Zion – whether you're looking for a challenging hike or a fun excursion for the family. (435) 772-3256.



Offering complimentary full hot breakfast, free high speed internet, indoor pool & Jacuzzi, 24 hour gym, & guest laundry.



Book online at www.ihg.com or call us! 217 S 100 W • Kanab, UT • (435) 644-3100





Come see us on your next trip to Zion!

435-644-5525 • KanabTourCompany.com KanabTourCompany@gmail.com

Kanab Utah City Map



EAST ZION & KANAB'S FEATURED RESTAURANTS FROM ZION GUIDE

Restaurant (Listed Alphabetically)	Address	Phone	Drinks/Vegan (W)ine, (B)eer, (M)ixe	Hours ed Drinks, (E)spresso, (V)egan items on menu	WI-FI
	272 F 200 S. Kanala				V
				11am-9pm Wed-Fri, Sun & Mon 7am-2pm Mon-Fri, Sat & Sun 8a	
Juniper Ridge Restaurant	2631 Hwy 89A, Fredonia	ı(928) 643-6094	W, B, M, E, V	5-11pm Tues-Sat	Yes

EAST ZION & KANAB'S FEATURED SERVICES, SHOPS & GALLERIES FROM ZION GUIDE

FOR EMERGENCIES DIAL 911

FOR EN	MERGENCIES DIAL 911		🕑 Red Rock Homes	1875 South Hwy 89, Kanab	(435) 644-3225
Services (Listed Alphabetically)			D Security Finance of Kanab	310 S 100 E #12, Kanab	(435) 644-8904
🛛 🛡 Audrey Lathim, Realtor	7 West Center, Kanab	(435) 689-0998	Shops (Listed Alphabetically)	,	(/
Best Friends Animal Sanctuary	5001 Angel Canyon Rd, Kanab	(435) 644-2001	15 American Goods/Kanab Tour Co.	176 S 100 E, Kanab	(435) 644-5525
Description of the second s	2450 South Hwy 89, Kanab	(575) 313-4650	18 Glazier's Market	264 S 100 E, Kanab	(435) 644-5029
The Canyons Collection	190 N 300 W, Kanab	(435) 644-8660	22 Honey's Marketplace	260 E 300 S, Kanab	(435) 644-5877
💯 Dreamland Safari Tours	Serving the greater Kanab area	(435-644-5506	7 Little Hollywood	297 W Center St, Kanab	(435) 644-5337
ERA Utah Properties	7 West Center, Kanab	(435-644-2606	4 Moqui Cave	4581 US-89	(435) 644-8525
🔁 GarKane Energy	1802 S Hwy 89A, Kanab	(435) 644-5026	29 Pioneer Creations	55 North Main, Fredonia	(928) 643-7020
🕑 Kanab City	37 North 100 East, Kanab	(435) 644-2534	10 Terry's Photo Shop	19 W Center St, Kanab	(435) 689-0443
🗹 Kanab Massage	67 West 200 South, Kanab	(435) 644-8492	1 The Rock Stop	385 W State St, Orderville	(435) 648-2747
🕑 Kanab Realty	310 South 100 East, Kanab	(435) 229-6911	2 White Mountain Trading Post	10 W Hwy 9, Mt Carmel	(435) 648-2030
Kane County Visitors Bureau	78 S 100 E, Kanab	(435) 644-5033	Entertainment		
🖸 Karen Heet (Adobe Realty)	323 South 100 East, Kanab	(435) 644-2232	🧿 Redstone Theater	29 W Center St, Kanab	(435) 644-2334
Maynard Dixon Museum	2200 State St, Mt Carmel	(435) 648-2652	To get your business on this map and c	directory please call Josh at 435-6	32-1555 for details.



Garkane

propane inc.



Organic On-site Garden • Vegetarian friendly Dog-friendly Patio Dining • Famous Desserts



Open 5-9 pm Tuesday - Sunday • 198 S 100 E, Kanab (435) 644-2848 • WildThymeKanab.com



STABLE PRICES NO HIDDEN COSTS www.GarkaneEnergy.com



Custom Full Service Meat • Ice • Dry Ice • Deli **Bakery** • Large Fresh Produce Section





Fuel, Snacks & Drinks Car Wash **RV Supplies & Dump**



Choose 15¢/gal. off gas OR \$4 OFF S8 carwash with Glazier's Market purchase of \$50 or more

264 S. 100 E., Kanab, Utah (at the light 300 S. & 100 E.) • GlaziersMarket.com

Get much more East Zion & Kanab area info at ZionGuide.com



Mention this ad for 10% off your total.

"LIVE WHERE YOU LOVE TO PLAY!"

LA ESTANCIA

La Estancia is a beautiful Planned Community ideally located just two minutes from the heart of down town Kanab but close to all of the natural wonders that have made Southern Utah famous. The world famous Best Friends Animal Sanctuary is just 5 miles north of La Estancia (visitors are welcome). If you are an outdoors person, then you will love having the National Parks in your back yard from Brian Head ski area, to Lake Powell, to Zion and Grand Canyon National Parks, you'll never run out of outdoor activities. La Estancia instills the sense of a remote retreat thanks to unmatched views and luxury home values you'll have to see to believe.



The La Estancia real estate market includes a selection of magnificent view lots as well as a variety of move-in-ready or build-to-suit homes that will ignite your imagination.

If you are looking for a place to move that has everything to offer for the outdoors adventurer or you are looking for a place to retire and spend time doing the things that you love then you will love spending your days enjoying the incredible beauty outside your backdoor here in La Estancia. People really do fall in love with the Kanab area because it is all about people and togetherness, and you will find others who enjoy the same things you do. Learn more about the outdoor activities nearby, and you'll see for yourself all that we have to offer.

Homes starting in the mid \$260,000s!



Utah Properties

435-689-0205

For photos, info & video Text 128940 to 35620

Becky.ERAUtah@amail.com

COME OUT AND PLAY

What better way to kick off spring than playing in and around Kanab! Surrounded by Lake Powell, Zion National Park, Bryce Canyon National Park, Coral Pink Sand Dunes, the Grand Canyon, and dozens of other scenic wonders. Kanab is the perfect basecamp for outdoor adventure. For more information on lodging, dining, and attractions, go to VisitSouthernUtah.com

NATIONAL TRAILS DAY	TOP OF ZION	JACOB HAMBLIN DAYS
June 2, 9am - Noon	June 8 & 9	June 15 & 16
Kane County Visitor Center	topofzion.com	jacobhamblindays.com
BAR G WRANGLERS @ REDSTONE THEATER Monday - Saturday at 8pm redstonetheater.com	KANAB OUTDOOR MARKET Every Saturday 4-9pm Comfort Suites grass area	FATHER'S DAY SHOW & SHINE CAR SHOW June 16 Duck Creek Village www.DuckCreekVillage.com