

KANAB ANTICIPATES BUSY FALL WITH SEPTEMBER AND OCTOBER EVENTS. SEE PAGE 15.



For reservations call (435) 772-3700 or www.switchbackgrille.com



- Burgers Brats Rice Bowls
- Hot and Cold Sandwiches
- House-Smoked BBQ
- Full Bar

1149 Zion Park Blvd • 435-772-3700 Noon to lopm Daily • switchbackgrille.com

Welcome To Zion! From your friends at Zion Guide

ZION GUIDE CONTENTS

Dining & Shopping Kanab Area Featured Shops & Restaurants 19 Springdale Featured Restaurants11 **Events** Zion Area Annual Events Calendar...... 17 Zion Area Current Events Calendar 16 Zion Area Event Features 15 Hiking Locals' Guide To Hiking Preparedness...... 5 Less-Traveled Zion Hikes 8 Popular Zion Hikes 9 Maps Greater Southern Utah & Zion Area Map 12 Kanab Utah Business & Services Map...... 18 Springdale Utah Business & Services Map 10 **Shuttle & Parking** Zion Cayon Shuttle & Parking Info......6 Zion Canyon Shuttle Map 7 Tips, Info, & Fun Guide to Utah's Liauor Laws...... 10 New to Zion for 2018 4 Safety. General. & Minimizina Impact Tips....... 3 Southern Utah State & National Park Listing...... 13 Zion Visitation and Temperature Graph 14 Published by The Independent, St. George, Springdale, & Kanab, UT. 435-656-1555. Online at ZionGuide.com.

Top Things To Do In Zion



Get some great hiking in

Zion National Park is known for its scenic landscape and unrivaled hikes. No matter your fitness level, there are hikes here for you. Please go to ZionGuide.com to see the details on many area hikes.

Spend a day in Springdale

Springdale is unique to our national park system in that it is almost completely surrounded by Zion National Park. So when you're in Springdale, you're right in the middle of Zion Canyon.

Catch an event

Not only does Zion Brew Pub have live music every Saturday, the property also hosts a handful of events throughout the year, as do the Bit and Spur restaurant, Tanner Amphitheater, Bumbleberry Inn, Wildcat Willies, and several other locations.

Try a guided tour

Jeep, helicopter, ATV, canyoneering, horseback riding, or mountain biking, guided tours are all available. Many of these tours take you outside Zion National Park boundaries and give you a unique perspective on Zion's canyons and plateaus from surrounding areas of southern Utah. Check out ZionGuide.com for listings and ads.

Visit the east side of Zion and spend a day in Kanab

The east side of Zion is generally less crowded, making hikes more accessible and private. These are some of the most enjoyable hikes in the canyon. You can spot wildlife you won't see elsewhere in the canyon. The city of Kanab, situated east of the canyon, is full of unique attractions, like the Little Hollywood Movie Museum and the Best Friends Animal Sanctuary.

Take lots of pictures, leave only footprints

Be sure you've got extra charged batteries, smartphone cables, and memory cards so you can capture all the magic of Zion National Park. Additionally, there are numerous photo tour and guiding companies to assist you. Thank you for visiting the Zion National Park area.









Unaffiliated Candidate
Utah House District 73

Learn more about Marsha's campaign: marshaholland2018.com

★ PEOPLE FIRST ★

Paid for by Marsha Holland 2018



Offering complimentary full hot breakfast, free high speed internet, indoor pool & Jacuzzi, 24 hour gym, & guest laundry.



Book online at www.ihg.com or call us! 217 S 100 W • Kanab, UT • (435) 644-3100

Safety Tips For Zion

Emergencies

For 24-hour emergency response, call 911 or (435) 772-3322. The Zion Canyon Medical Clinic is located in Springdale near the south entrance to the park. For hours, please call (435) 772-3226. Other medical clinics are located in Hurricane. The nearest hospitals are in St. George, Cedar City, and Kanab.



Hydrate and use refillable water bottles

It is easy to get dehydrated while hiking and walking in the desert, so pack along extra water, and be sure to take rest and water breaks on long hikes. There are a number of places to refill your water bottles in Zion National Park including the visitors' center and Zion Lodge as well as a new hydration station at the Springdale bus stop in front of The Bumbleberry Inn and Zion Canyon Brew Pub.

Be cautious near steep cliffs

Falls from cliffs on trails can result in death. Loose sand or pebbles on stone are very slippery. Be careful of edges when using cameras or binoculars. Never throw or roll rocks because there may be hikers below you. Stay on the trail. Stay back from cliff edges. Observe posted warnings. Please watch

Watch for flash floods

All narrow canyons are potentially hazardous. Flash floods, often caused by storms miles away, are a real danger and can be life threatening. You are assuming a risk when entering a narrow canyon. Your safety is your responsibility.

Pack it in, pack it out & use recycling bins

Each month, Zion National Park pays many thousands of dollars to haul away waste collected from garbage cans and recycling bins. Your experience and that of everyone who visits Zion Canyon can be improved by never littering and making sure you pick up any trash you see along the way. Recycling bins are placed strategically throughout Zion Park, and it is highly encouraged for everyone to use them.

Tips To Minimize Your Impact



Please stay on the marked trails

Hiking off trails can lead to loss of vegetation, soil compaction, erosion, and unsightly scars on the landscape. Remember, if you bring it in, please pack it out.

Go before you go

It is always a good idea to use the restroom before you begin a hike since facilities are limited to select locations. If you do need to take care of your business, please pack it back out.

Be respectful to the wildlife

Feeding, harming, or capturing wild animals is illegal and can cause injury or death to the animal. Animals can become aggressive beggars when fed.

Please leave it how you found it

It is illegal to remove anything from Zion National Park, including flowers, rocks, or anything else that you might find. Do not write or carve on natural surfaces.

General Tips For Zion

Park in Springdale and ride the shuttle

If you are entering Zion National Park through the South entrance it's highly recommended that you park near one of the furthest shuttle stops in Springdale to help minimize traffic congestion in Springdale. The shuttle stops are numbered 1 through 9, with 9 being the final stop at Majestic View Lodge. You can almost certainly avoid traffic and assure your seat on a shuttle if you park near any of the 9 bus stops in Springdale where there's



paid parking on the sides of State Route 9. See our parking and shuttle info for full shuttle schedule, list of stops, and a list of the paid parking lots. Parking in one of the parking lots is generally slightly cheaper than the paid on-street parking. Springale's hotels also offer free parking to their guests.

To avoid the crowds, go early or later in the day

Often during peak times, the park runs at capacity and has more people than the shuttle system and trails can comfortably accommodate. Consider getting up extra early or trekking out midday after the initial rush has flooded in. You'll still want to ride the shuttle.

A note about pets

Leashed pets may be walked on the Pa'rus Trail. However, pets are not permitted on any other trails, on shuttles, in public buildings, or in the wilderness. Pets must be under physical control on a leash less than six feet long at all times. The interior temperature of a vehicle can quickly warm to dangerous levels. Avoid leaving animals in vehicles. Boarding kennels are available in Rockville, Kanab, Hurricane, St. George, and Cedar City.

Tips To Maximize Enjoyment

The most visited 10 to 12 hikes in Zion National Park have a lot of competition. If you'd rather not feel like you're in the line at a theme park, consider seeking out a less traveled path. Check out our newest features, Popular Zion Hikes and Less-Traveled Zion Hikes.



Consider coming back again in the low season

Starting in the fall, the number of visitors to Zion Canyon starts to dwindle, and by December it's significantly less than in the heat of the summer. It is simply a different experience to see Zion in the winter with the snow-capped monoliths. Most hikes are still accessible and are less crowded. You can also drive your car to the Temple of Sinawava parking lot. The shuttles stop running by November and don't start back until March.

Check out Kolob Canyons and Kolob Terrace Road

With gargeous open spaces and plenty of dirt roads to explore, Kolob Terrace Road is one of Zion's best kept secrets. You'll notice the air getting cooler as you gain elevation, and you'll find plenty of beautiful views worth stopping at for a quick photo op. The Kolob Terrace Road turnoff is in Virgin, so watch for signs. However, portions of the Kolob Canyon District of Zion National Park (located at Exit 40 on Interstate 15) are inaccessible due to construction. Kolob Canyon Road, the visitor center, and the parking lot off of I-15 will remain closed to through November. The Taylor Creek Trail, the Timber Creek Overlook Trail, the Lee Pass Trailhead, and other areas accessible via Kolob Canyons Road will not be available to the public.

ZionOutfitter.com



- Narrows
- Outfitting
- Clothing
- Gear
- Bikes
- Showers
- Laundry

TRAILHEAD Gifts and Gear

Zion T-shirts, Hats and Souvenirs

Unique Gifts • Hiking Gear Jewelry • Kids Toys • Rocks Teva • Adidas • Hydroflask CamelBak • JanSport



145 Zion Park Blvd. Springdale, UT • (435) 772-2420 Customer parking available, in the Zion Canyon Village at the south entrance to Zion National Park

ENJOY THE BEST VIEWS AND BEST FOOD IN SPRINGDALE!

SOUTHWESTERN FARE **VEGETARIAN & GLUTEN-FREE OPTIONS BEER & WINE**





Open 7 Days • Noon to 9:30pm 445 Zion Park Blvd, Springdale • (435)772-0283 • WhiptailGrillZion.com



New to Zion for 2018

New to Springdale and Zion National Park in 2018 are on-street paid parking policies in Springdale, changes in the reservation policy for the park's South Campground, closures in the park's Kolob Canyon District for construction purposes, and new bike paths in Springdale.

Bike paths in Springdale



Bike paths and lanes now exist through the entire length of Springdale. There is still a bike path from the Junction Chevron to Rockville. There

are now clearly marked bike lanes from that Chevron to the park's south entrance at Zion Canyon Village. They are to be traveled in the same direction as automobile traffic. Bikes can be rented from two shops in Springdale as well as Zion Lodge,

located inside the park. While electric bikes are allowed in Springdale, they are not allowed in the park.

For more information visit ZionGuide.

Paid parking in Springdale

Since April, Springdale has imple-

mented new street parking policies. All public streets in Springdale are now designated as paid permit parking, parking, or no parking. Free onstreet parking is no longer avainable in Springdale.

Parking rates are \$1 for the first

hour of parking and \$3.50 for each additional hour, or \$22 to park all day. Paid on-street parking will be enforced seven days a week from 6 a.m. to 6 p.m. The town will issue parking citations to vehicles parked in a no parking area, in a residential permit parking area without the appropriate permit, in a paid onstreet parking zone without paying the required fee, and in other situations that violate the town's parking ordinance.

Springdale residents are eligible for residential parking permits that allow unlimited on-street parking on streets designated as residential permit parking areas or in any paid on-street parking area in town for two consecutive hours each day. Residents desiring to park in paid parking areas for periods longer than two hours will need to pay the appropriate parking fees described above. Residents can apply for residential parking permits at springdaleparking.com.

Information about the new paid parking policies is available at springdaleparking.com.

Kolob Canyon closures


Access to portions of the Kolob Canyon District of Zion National Park is re-



stricted due to construction that began May 1. All of Kolob Canyon Road, the visitor center, and the parking lot off of Interstate 15 will be closed to traffic during the seven-month project. The Taylor Creek Trail, the Timber Creek Overlook Trail, the Lee Pass Trailhead, and other areas served via Kolob Canyons Road will not be available to the public.

Visitors will be able to access the La Verkin Creek Trail and hike to the Kolob Arch via the Hop Valley Trail. They may access the Hop Valley Trailhead from the Kolob Terrace Road. Overnight trips require a permit. There are many surrounding state parks, U.S. Forest Service, and public land scenic areas to consider as alternatives to Kolob Canyons during this closure.

South Campground reservations



In March, the South Campground at Zion National Park became accessible only by reservation. Reservations for campsites at the South Campground may be made two weeks prior to campers' arrival dates online at recreation. gov or by calling (877) 444-6777. Reservations are needed as the campground is full every night during the reservation season.

Campsite fees are \$20 per night for individual campsites and \$50 for group sites. Owners of Interagency Senior/Golden Age or Interagency Access/ Access Passes receive a 50 percent discount on individual campsites. There is no discount on group sites, nor is there a discount on camping fees for Interagency Annual Passes.

Shaded tree sites can only accommodate vehicles with a maximum height of 12 feet and 6 inches. More information on camping is available by calling (435) 772-3256.



4 East Center Kanab, Utah • (435) 644-8191







Zion Safety - Please Read

DON'T BE A STATISTIC: THE LOCALS' GUIDE TO HIKING PREPAREDNESS

By Jason Gottfried

National parks are seeing an uptick in helicopters carrying unfortunate hikers out of precarious situations.

In 2017, the National Park Service reported 324 search-and-rescue operations, which means 324 extremely unpleasant vacation experiences — nearly one a day. In 2014, the reported number was almost half that. The majority of those rescues occurred in Zion and Bryce Canyon National Parks, and most hikers who end up getting into trouble are either in their 20s or are older than 60

Despite our highly skilled and dedicated rescue teams' valiant efforts, not everyone made it out of their predicaments safely. Twelve people lost their lives in Utah's national parks in 2017 alone.

It's hard to imagine one wanting a vacation amid the splendor of our national parks to involve search

and rescue teams or a close encounter with death.

Zion National Park is often referred to as an outdoor Disneyland. But this is the wilderness, and it's far less forgiving than any theme park. Here are some tips for how to safely enjoy your time in Zion Canyon.

Bring water

You lose more water through perspiration than you

realize, and if you are used to a more moist climate — and nearly any climate is less arid than southern Utah — you can become dehydrated quickly without realizing it.

The National Park Service recommends that hikers bring one gallon of water per hiker per day. There are fill stations throughout Springdale and the park that provided filtered water at no charge.

Natural water sources in the park such as creeks and streams are not reliable sources of clean drinking water. If you find yourself in a situation wherein you need water but have none, it is strongly advised that any locally-sourced water intended for consumption first be filtered, boiled for at least 10 minutes, or treated with iodine before consuming.

Wear appropriate clothing

While most paths and trails are well maintained, this is the great outdoors, and a little loose gravel or slickrock can lead to injury — or worse. Think of appropriate footwear as an insurance policy — and if you are a little nervous, a hiking stick never hurts. Also, dress lightly if it's going to be hot, but be sure to use appropriate sun protection like sunscreen and large-brimmed hats, because suffering from sunstroke or severe sunburn during an already taxing hike can be brutal.

Hike at your skill level, and don't

Trails in Zion range from short and easy to long and challenging. Don't overestimate your ability and endurance level. And don't engage in horseplay or other activity that might endanger yourself or others. Some of Zion's hikes are steep, and you wouldn't be the first person to tumble down a hill — or worse, fall off a cliff. Zion is beautiful, but it's also dangerous, so respect yourself and others by respecting the terrain.

Leave wildlife alone

Animals instinctively avoid humans, but the area is home to everything from poisonous snakes to mountain lions. Never approach local wildlife — and never try to feed them. This can result in injury to visitors, and numerous visitors have required stitches after attempting to hand-feed animals. But when humans feed wildlife, it's also not good for the animals, who are already best suited to feed themselves.

Hike sober

Sometimes relatively stationary outdoor activities like boating or camping involve enjoying an adult beverage or two. But when you're hiking the varied terrain of our national parks, you don't want your coordination, balance, or judgment to be impaired to any extent. Zion Canyon,

Springdale, and Kanab are home to several fine restaurants and bars — but visit them for a cocktail after your hike, not before.

Our park rangers are diligent and proactive when it comes to aiding visitors to our national parks. But they can only do so much. Take precautions when hiking in Zion so that your visit here is memorable.

Find much more at ZionGuide.com





Kendra Hafen, Realtor


435-819-0875

Duane Barnson, Realtor

435-689-0220

Becky Glover, Realtor

YOUR HOMETOWN



97 Bumbleberry Lane Springdale, UT 84767 • (435) 772-3224





Zion Canyon Shuttle & Parking Info

PARKING & SHUTTLE INFO

There is paid parking throughout Springdale. As of early 2018 most of the parking alongside Zion Park Blvd/Mt Carmel Highway is now public paid parking. There are also numerous public parking lots, check out the list at the end of this feature. It is recommended you park in Springdale and ride through town to the dropoff at the park entrance. By doing so you will avoid the bumper-to-bumper lines that often happen during peak days and times, and that can extend well into town. There is paid parking on Lion Blvd, behind Whiptail Grill, and also a lot about one city block from the south entrance to the park. Other free and paid parking is coming online in 2018, watch for signs.

The average wait for a shuttle bus in Springdale is fifteen minutes or less. The wait is longer in the morning and evening, but shorter during peak hours. The shuttle schedule is subject to change. Please check at the shuttle stops and online at ZionGuide.com for current information.

Here's a list of Paid Parking lots in springdale: Zion Parking Solutions - 50 Zion Park Blvd Zion Outfitter LLC – 95 Zion Park Blvd Tsunami Juice & Java – 180 Zion Park Blvd Zion Coffee Company (Café' Soliel) – 205 Zion Park Blvd

Zion West Properties – 358 Zion Park Blvd Zion Park Lot (behind Whiptail) – 445 Zion Park Blvd


Zion Park! (Behind Zion Adventure Company) – 38 Lion Blvd

Switchback Grille – 1149 Zion Park Blvd Bit & Spur – 1212 Zion Park Blvd Parkco – 1216 Zion Park Blvd

2018 ZION SHUTTLE SCHEDULE

| May 13-Sep 30 | Oct 1-Oct 28 Oct 29-Nov 10 |
|--|--|
| Zion Canyon Shuttle First Bus from Zion Canyon Visitor Center 6:00 am | 7:00 amTBD |
| Last Bus to Springdale Shuttle from Temple of Sinawava | 7:15 pmNo service 7:30 pmNo service |
| Last Bus from Zion Canyon Visitor Center 8:30 pm from Temple of Sinawava | |
| Springdale Shuttle First Bus from Majestic View Lodge | |
| Last Bus to Zion Canyon Shuttle from Majestic View Lodge | |
| Last Bus from Zion Canyon Villiage 10:00 pm | |





Extensive Collection of Authentic Native American Art from the Southwest

Jewelry
Pottery
Fetishes
Rugs (Navajo & Zapotec)
Katsinam (Kachinas)

Baskets
Sculpture
Dreamcatchers
Paintings
Sandpaintings

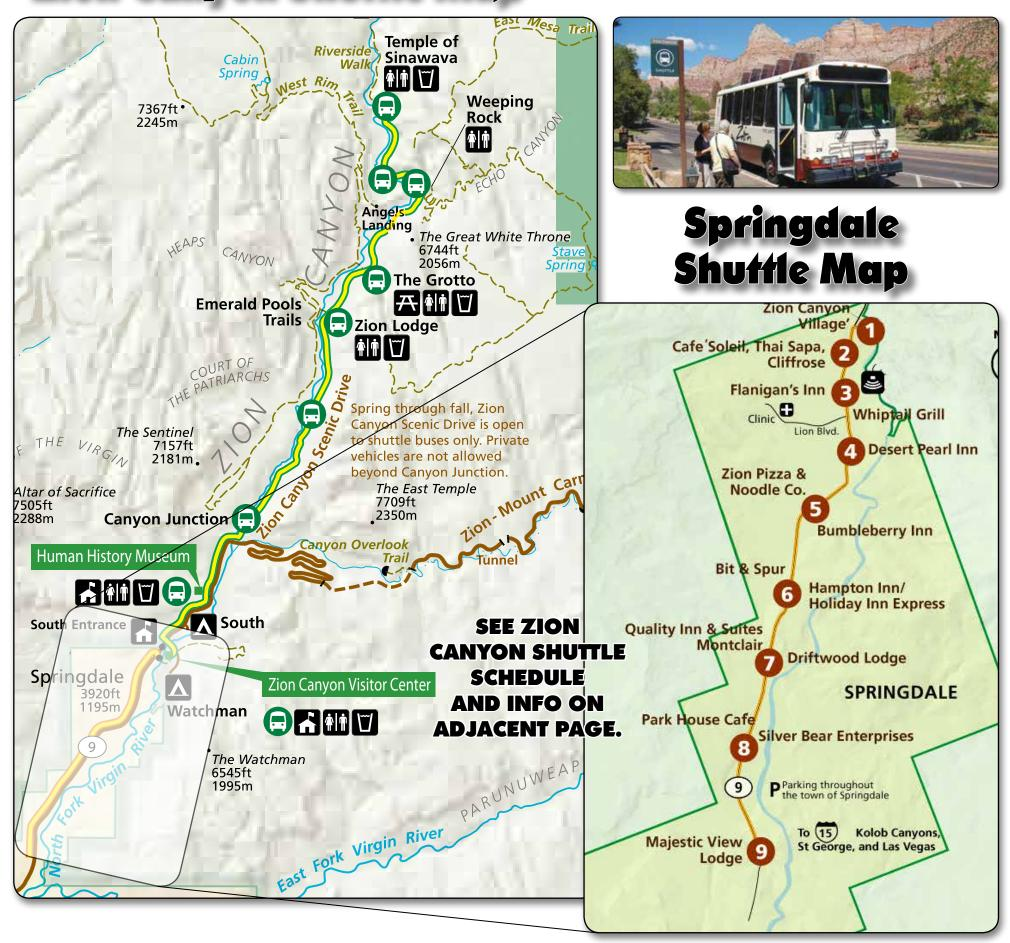


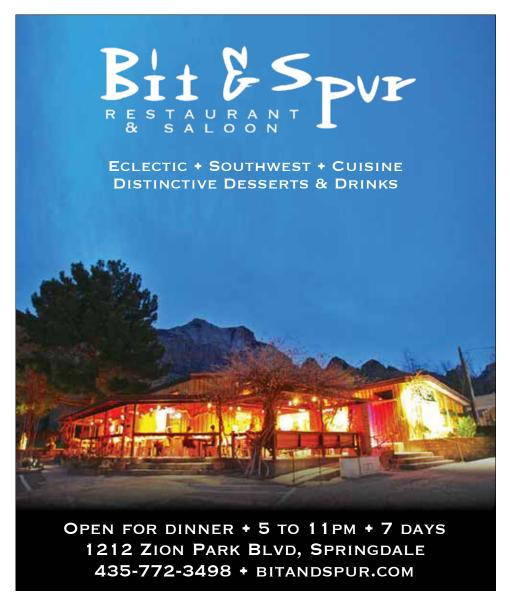
291 Zion Park Blvd. Springdale, Utah (435) 772-3353 • www.TribalArtsZion.com






Zion Canyon Shuttle Map







Less-Traveled Zion Hikes

Hiking is popular in Zion National Park, and popular hikes are seeing record visitation at peak days and times. For a less congested trek, consider these less-traveled hikes.

Northgate Peaks

By Don Gilman

The Northgate Peaks trail in the Kolob Terrace section of Zion National Park is an amazing trail with spectacular views. The trail itself is nearly flat, making it a perfect hike for families

To reach the Northgate Peaks trailhead, take State Route 9 to the town of Virgin. Turn left onto Kolob Terrace Road. Drive for 15.7 miles through increasingly spectacular country until the short spur road (on the right) for the Wildcat Trailhead is reached. Drive a few hundred feet to the large parking area.

The trail heads east across grassy plains and stands of Ponderosa Pine with dynamite views of the towering Pine Valley Peak to the west. Soon the trail will be fully in the forest with limited views. After 0.9 miles, the junction

with the Hop Valley trail is reached. Continue east, and 0.1 miles further, the junction with the Northgate Peaks Trail is reached. Head south on this trail for another 1.1 miles until the end of the official trail is reached at a rocky basalt bluff with epic views of the Northgate Peaks to the east and west and of North Guardian Angel to the south.

For families with young children, this makes an excellent turn around spot. $\,$

Gifford Canyon

By Bo Beck

Gifford Canyon offers a nice stroll through a sandy wash and is very charming when water is running. This hike is nearly 3 miles long and will take about 2 hours to finish.

To start this hike, park in the lot located immediately east of the Zion/Mt. Carmel Tunnel. The trail begins at the backside of the restrooms at the back of the parking lot. There will be a steep, sandy path to climb down before you enter Pine Creek slot. Follow the path upstream for almost 75 feet, and look for

a 15-foot wall of slickrock. You can scramble up the rock or look for the beaten path on the backside of the rock.

On top of this wall is a narrow dirt path that is crowded by rock and vegetation. It winds around the mountain to a dead end with a beautiful view of the mountain where the Canyon Overlook Trail is located, opposite is Gifford Canyon.

The path will lead past stone bridge and to another minor slickrock climb. At the end of the canyon, there is a circle of cliffs preventing further exploration without climbing up the sandstone.

Chinle Trail

By Greta Hyland

Chinle Trail is an off-the-beaten-path trail located in the lower elevation west desert wilderness area, offering wide vistas, desert landscapes, and a reprieve from the more touristy trails in the park. Though it's a long trail, it's a mellow hike that can be cut off whenever you feel like turning around. It's a great hike with kids because it's not treacherous, slippery, or steep. Avoid it after snow or rain as it will be muddy.

The Chinle Trailhead starts outside of Zion, south of Springdale. If you are coming from St. George, the turn is about a block before you hit the apple orchard and stand as you leave Rockville off of State Route 9. There is a parking area off the right of Anasazi Way near the Anasazi Plateau housing development. If you hit houses, you missed it.

And yes, the trail starts below the housing development and takes you right through it. Don't worry though, it doesn't last long.

Shortly after you get through the housing development, you will hit a sign letting you know you are entering the Zion Wilderness. At this point, you can breathe a sigh of relief, because you have gotten away from civilization to enjoy nature, and chances are that you won't see another soul until you return to your car.

Many Pools

By Candice Reed

The route is moderate with a gentle uphill climb to an alcove, but plan for a strenuous hike if you continue to the East Rim.

The route begins right off the highway. Drive to the pullout near the second drainage on the north side of the State Route 9, about 0.8 miles after the smaller tunnel. Walk carefully along the road about 150 yards and drop down into a sandy bowl on the north side of SR-9. There is a trail for a short distance, and then the sand turns into large flat stones that you can pick and choose to walk on, depending on your sense of balance. A short distance off the road, filled pools carved into the rocks appear. Ponderosa Pines and Juniper trees twisted by the wind are a good backdrop to the reds and whites ribboned through the rocks.

Hidden Canyon

By Bo Beck and Tanya Milligan

The Hidden Canyon Trail was closed Aug. 28 due to rockfall. Please check with the Park Service before attempting this trail.

Hidden Canyon features steep ascents, narrow foot paths, and switchbacks on a narrow cliffside with exposure at high elevations. Some parts have chains to use for assistance. Be cautious near slippery sandstone areas with steep dropoffs. Expect full sun in most places after the early morning. Once you are into the canyon, it is shady and surprisingly cool.

This impressive 2.2-mile roundtrip hike begins at the same busy trailhead as Weeping Rock, Observation Point, and the East Rim. Begin at the Weeping Rock Trailhead, which quickly splits to the left. The trail you want to follow bears right toward the East Rim, Observation Point, and Hidden Canyon. Watch for a sign that indicates the direction to Hidden Canyon.

A well-traveled path takes trekkers between sheer sandstone walls rising up hundreds of feet, made up by some of Zion's

most famous landmarks: Cable Mountain and the Great White Throne. Once beyond the end of the actual trail and into the slot canyon, look for small sandstone caves and a 20-foot long arch. Be careful to only explore as far as you know is safe for you! Few should ever venture past the freestanding arch.

Sandstone pools at

the end of this hike are a favorite spot of the delightful and boisterous canyon tree frogs. Look for the tiny gray creatures near the water, and listen for their loud trilling. Past the pools is the end of the Hidden Canyon Trail.


Overlook Trail

By Charlotte Emett

The Overlook Trail is a short, beautiful hike located on the east side of Zion National Park, just outside the Mt. Carmel tunnel. The hike is about one mile roundtrip, and it usually takes people about an hour. It is definitely one of the easier hikes in Zion, but it's still considered a moderate-level hike due to a few exposed areas and sandstone pathways, which can be slippery

The Overlook trailhead lies right outside of the Mt. Carmel tunnel by the ranger booth. Exit the tunnel too quickly and you'll miss it.

It begins with a staircase carved out of the sandstone leading up and away from the road. Soon, you'll be walking along the side of the mountain and looking down into a thin crevice known as Pine Creek Canyon. At about halfway, you'll walk across a bridge that wraps around a corner and leads to an area of recessed rock wet with the moisture that caused it to erode and be filled with ferns growing out of the sandstone.




OPEN 7 DAYS · 7am - 9pm

897 Zion Park Blvd · Springdale, UT

435-772-0115 · PortersSmokehouse.com





Popular Zion Hikes

Warning: These hikes are very popular and often overcrowded. While they are well worth doing, expect them to be a little


If you are feeling up to some of the more difficult hikes, try some of these popular

Due to damage from the July 11 storm, the lower West Rim Trail including Angels Landing, the Kayenta Trail, and the Upper Emerald Pools Trail are closed until further notice. The Angels Landing trail is anticipated to reopen mid to late September. Extensive repair work will be required before some trails can be opened. Given the engineering and extensive repairs required, we still do not have an estimate for when the other trails may reopen to visitor use. Trails will be opened as soon as it is safe to do so.

Angels Landing via West Rim Trail

Possibly the most popular hike in Zion,

Angels Landing takes around four hours to complete and covers just under 5 1/2 miles. As you work your way up the 1,488-foot change in elevation, you'll want to look out for long dropoffs. This hike is not for young children or people with a fear of heights. Be sure to enjoy, but be careful along the last section of the hike, which is a steep, narrow ridge to the summit. The hike starts at The Grotto.



Observation Point via East Rim Trail

This hike climbs through Echo Canvon to a viewpoint of Zion Canyon and offers access to Cable Mountain, Deertrap, and East Mesa trails. Plan for at least half of a day as this hike takes around five hours to complete and stretches over 8 miles. The 2,148-foot change in elevation from start to finish has long dropoffs, so be careful. Like Hidden Canyon Trail, this hike starts at Weeping Rock.

The Narrows via Riverside Walk

A full-day hike at 8 hours, the Narrows can pose extra dangers depending on the weather. High water levels can prevent access to the Narrows, so be sure to check with the visitor center before beginning this 9 1/2mile hike. You'll start this hike at Temple of

Kolob Arch via La Verkin Creek Trail

Getting to Kolob Arch via the La Verkin Creek Trail follows Timber and La Verkin creeks and connects to the trail to Kolob Arch, one of the world's largest freestanding arches. A full-day hike, it will take around 8 hours to finish the 14-fourteen mile trip. This hike starts at Kolob Canyons Road.

If you are looking for something more moderate, try some of these mid-range hikes.

Starting at the Zion Canyon Visitor Center, this hike takes about two hours and covers just under 3 miles. The 368-foot elevation has some minor drop-offs and ends at a view point for Tower of the Virgin, lower Zion Canyon, and Springdale.

Middle Emerald Pools Trail

A two-hour hike, Middle Emerald Pools has long drop-offs. The unpaved trail to the Middle Emerald Pools has loose sand and slippery rocks. You'll cover two miles in 2 hours over the course of a 150-foot elevation gain. The hike starts at Zion Lodge.

Upper Emerald Pool Trail

Starting at Zion Lodge, this is a shorter trail covering one mile in about an hour. You will rise 200-feet in elevation, and there are

minor drop-offs.

Kayenta Trail

This two-hour hike starts at the Grotto and goes for two miles. You'll gain 150 feet in elevation, and the trail does have long drop-offs. This unpaved climb connects the Grotto to the Emerald Pools trails.

Canyon **Overlook Trail**

Starting at Zion-Mt. Carmel Highway, this one-hour hike

provides a 163-foot gain in elevation over the course of a mile. This rocky and uneven trail ends at a viewpoint for Pine Creek Canyon and lower Zion Canyon. While this trail is mostly fenced, there are long drop-offs.

Taylor Creek Trail

You'll begin this five-mile hike at Kolob Canyons Road. It should take around 4 hours to complete and provides a 450-foot gain in elevation. Larger groups may need to split up, as this hike limits 12 people to a group. It follows the Middle Fork of Taylor Creek past two homestead cabins to Double Arch Alcove.

Timber Creek Overlook Trail

A quick hike, the Timber Creek Overlook Trail covers just one mile and 100 feet in elevation gain. It can be done in about 30 minutes. The trail follows a ridge to a small peak with views of Timber Creek, Kolob Terrace, and Pine Valley Mountains.

Those looking for something less strenuous should check out these easy hikes.

Pa'rus Trail

Starting at the Zion Canyon Visitor Center, this two-hour hike covers 3 1/2 miles and rises 50 feet in elevation. A paved trail that follows the Virgin River from the South Campground to Canyon Junction, Pa'rus Trail is wheelchair accessible and is open to both bicycles and dogs.

Archeology Trail

Also starting at the Zion Canyon Visitor Center, this short half-hour hike covers just under half a mile and rises 80 feet in elevation, making it a short but steep trail. This trail offers trailside exhibits and views of several prehistoric buildings.

Lower Emerald Pool Trail

Across from La Quinta

This paved trail leads to the Lower Emerald Pool and waterfalls. It also connects to the Middle Emerald Pools Trail. It should take about an hour and covers just over one mile with 69 feet in elevation gain.

Grotto Trail


Starting at Zion Lodge or the Grotto, this trail connects the two locations and can be combined with the Middle Emerald Pools and Kayenta trails to create a 2 1/2-mile loop. The non-loop version should take about 30 minutes and rises 35 feet over one mile.

Weeping Rock Trail


A short but steep hike, the Weeping Rock Trail offers trailside exhibits. This paved trail ends at a rock alcove with dripping springs. It rises 98 feet over just under a half mile. It can be completed in about 30 minutes.

Riverside Walk

Starting at Temple of Sinawava, this 1 1/2-hour hike cover just over two miles and rises 57 feet in elevation. While it is wheelchair accessable, there are minor dropoffs. The trail, which is paved, offers trailside exhibits as it follows the Virgin Rivet along the bottom of a narrow canyon.



Amidst the grandeur of Zion National Park



The **Zion Pizza & Noodle Co.** serves some of the finest pizza and pasta around. We use the freshest local ingredients, and cater to vegetarians and meat-eaters alike.



Springdale Utah Town Map





Breakfast, Artisan Panini Sandwiches, Salads, Pizza, Espresso Beverages and Smoothies

















Park House Cafe





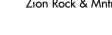


Bit &



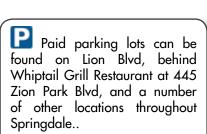












Other spots of note in Springdale include the library (located on Lion Boulevard, next to Town Hall), tennis/pickleball courts (also on Lion Blvd), and the Virgin River, which has numerous loctions of access, but Riverside Park is one of the best.



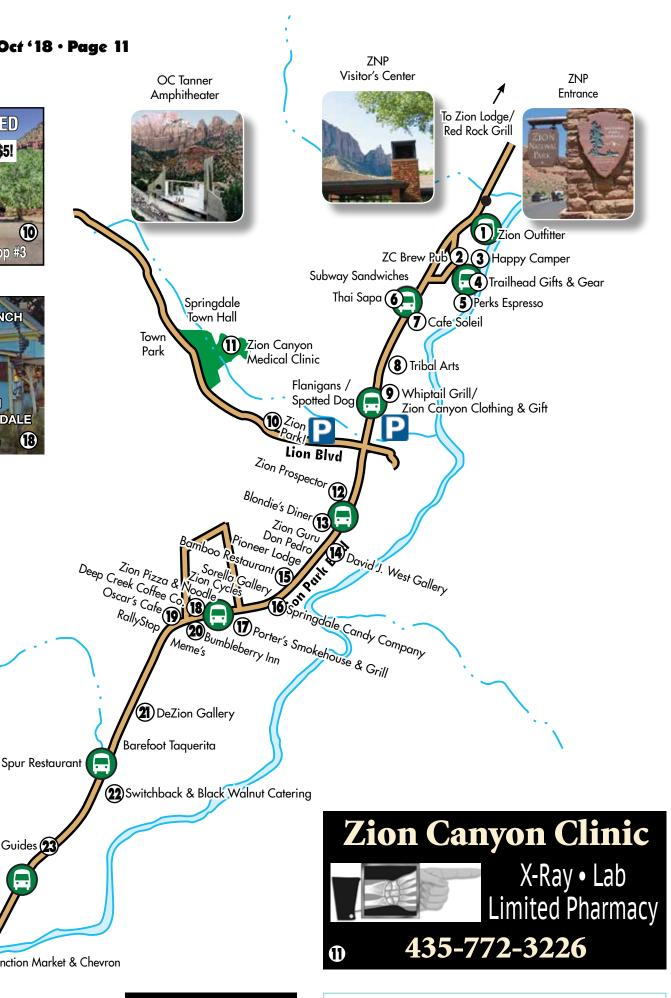


Get much more Zion~Springdale info at ZionGuide.com

GUIDE TO UTAH'S LIQUOR LAWS

If you order an alcoholic drink at the restaurant bar, don't be surprised when the bartender asks you to order some food with your drink. In Utah, restaurants may only serve alcoholic beverages with food. Customers don't have to order food each time they buy another drink. The beer sold in grocery stores and gas stations, and tap beer is a bit weaker in Utah, limited to 3.2% alcohol content by weight (4.0% by volume), about 0.5% less than a typical American domestic beer. You can buy full-strength beer, along with liquor and wine, in a state-operated liquor store. Please remember to tip your servers and drink responsibly! The Utah State Liquor Store in Springdale is located inside the Switchback.















Extensive Collection of Authentic Native American art from the Southwest

291 Zion Park Blvd. Springdale, Utah (435) 772-3353 • www.TribalArtsZion.com

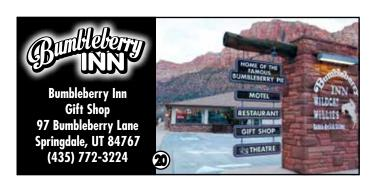


435-772-7700 ~ Zionlodge.com

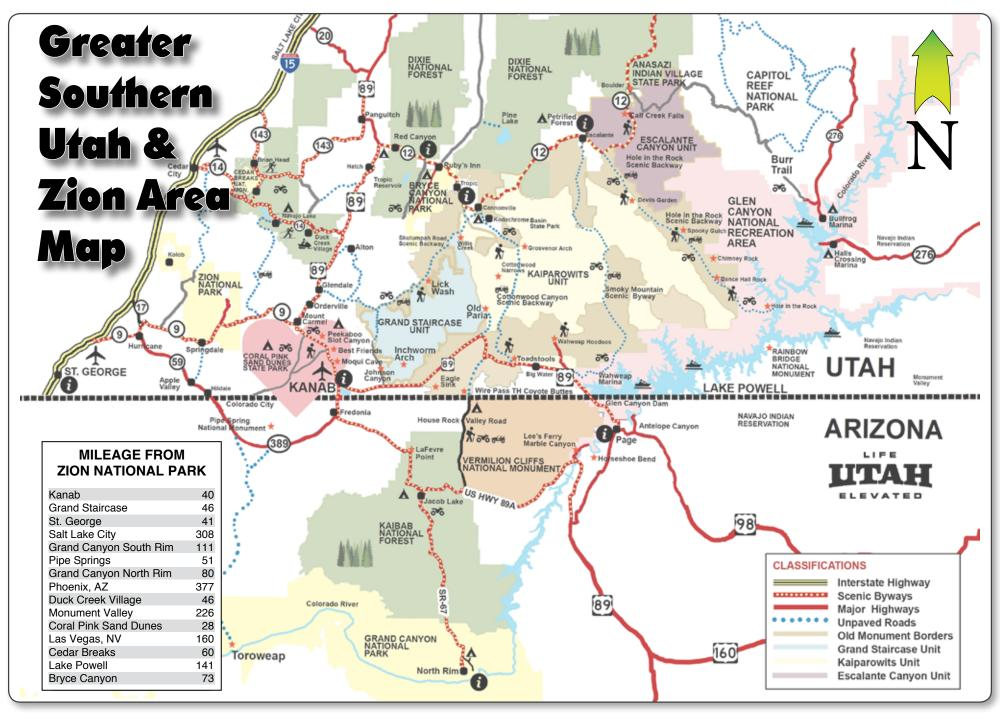
BEST SELECTION OF T-SHIRTS, SOUVENIRS,
BOOTS, SANDALS, WATER SHOES, HIKING GEAR,
LARGE SELECTION OF BALLCAPS AND HATS

ZION CANYON CLOTHING & GIFT

772-0572 • 445 Zion Park Blvd • Springdale




SPRINGDALE'S FEATURED RESTAURANTS FROM ZION GUIDE Drinks/Vegan **Restaurant** (Listed by address from ZNP Entrance) **Phone** Hours WI-FI (W)ine, (B)eer, (M)ixed Drinks (E)spresso, (V)egan items on menu Red Rock Grill 1 Zion Lodge 435-772-7760 W, B, M, E, V 6:30-10:30am, 11:30am-3pm, 5-10pm daily Yes Zion Canyon Brew Pub 95 Zion Park Blvd 435-772-0336 Noon-10pm daily W, B, V Yes 95 Zion Park Blvd 435-772-7805 8am-8pm daily Happy Camper Market B, V Yes 11:30am-9:30pm daily W, B, E, V 145 Zion Park Blvd 435-772-0510 Thai Sapa No Perks Coffee Shop 147 Zion Park Blvd 435-668-0446 7am-4pm daily Nο Subway Sandwiches 10am-5pm daily 180 Zion Park Blvd 480-478-2929 E, V Yes Café Soleil 205 Zion Park Blvd W, B, M, E, V 435-772-0505 7am-9pm daily Nο Spotted Dog Cafe 428 Zion Park Blvd 435-772-0700 W, B, M, E, V 7-11am, 5pm-9pm daily Yes Whiptail Grill 445 Zion Park Blvd 435-772-0283 W, B, V Noon-9:30pm daily Yes Moki 709 Zion Park Blvd 435-215-0520 W, B, M, E 7am-10am daily, 5:30pm-10pm Thurs-Mon Yes Blondie's Diner 736 Zion Park Blvd 435-772-0595 B, V 11am-8:30pm Mon-Sat Yes Don Pedro Mexican Restaurant 11am-10pm Mon-Sat, 11am-9pm Sun 792 Zion Park Blvd 435-772-0123 W, B, M, V No Casa de Amigo's 805 Zion Park Blvd 435-772-0422 W, B, M, V 11:30am-10pm daily Yes 11:30am-10pm daily Bamboo Chinese Restaurant 828 Zion Park Blvd 435-703-2882 Yes Zion Park Gift and Deli 435-772-3843 8:30am-9:15pm Mon-Sat 866 Zion Park Blvd E, V Yes Zion Pizza & Noodle 868 Zion Park Blvd 435-772-3815 4pm-10pm daily W, B, V No Porter's Smokehouse and Grill 897 Zion Park Blvd W, B, M, E, V 6am-9pm daily 435-772-0115 Nο 435-669-8849 6am-8pm daily Deep Creek Coffee Co. 932 Zion Park Blvd E, V Yes Oscar's Cafe 948 Zion Park Blvd 435-772-3232 W, B, E, V 7am-9pm daily No Meme's Cafe 975 Zion Park Blvd 435-772-0114 W, B, E, V 7am-10pm daily No Switchback Grille Restaurant 1149 Zion Park Blvd 435-772-3700 W, B, M, E, V 5-8pm daily No Jack's Sports Grill Restaurant 1149 Zion Park Blvd 435-772-3700 W, B, M, V Noon-9pm daily No 1212 Zion Park Blvd 435-772-3498 W, B, M, E, V Bit & Spur Restaurant & Saloon 5pm-11pm daily Yes King's Landing Bistro 1515 Zion Park Blvd 435-772-7422 W, B, M, E, V 5pm-9pm daily Yes Park House Café 1880 Zion Park Blvd 435-772-0100 W. B. V 8am-2pm daily Yes See detailed restaurant listings for Springdale and the greater Zion National Park area at ZionGuide.com.











Southern Utah State & National Parks

ANASAZI STATE PARK MUSEUM - This ancient Indian village in the heart of Utah's canyon country was one of the largest Anasazi communities west of the Colorado River. The site is believed to have been occupied from A.D. 1050 to 1200. The village remains largely unexcavated, but many artifacts have been uncovered and are on display in the newly remodeled museum. Anasazi State Park is in the picturesque town of Boulder on State Route 12. Group and individual picnic areas are available. There is no camping. (435) 335-7308.

BAKER - Baker Reservoir is a small lake on the Santa Clara River four miles north of Veyo on Utah State Route 18. It is a 63-acre lake with an average depth of about 20 feet. Many people come to the reservoir to camp at one of its 10 campsites and to fish. The reservoir is stocked with rainbow trout and contains brown trout green sunfish, crayfish, redside shiner, and mountain sucker. It has picnic areas and vault toilets. There is a fee for visiting the reservoir and no boat ramp.

BRYCE CANYON - Bryce Canyon National Park is a scientist's laboratory and a child's playground. Because Bryce transcends 2,000 feet of elevation, the park exists in three distinct climatic zones: spruce/fir forest, ponderosa pine forest and pinion pine/juniper forest. This diversity of habitat provides for high biodiversity. Here at Bryce, you can enjoy over 100 species of birds, dozens of mammals, and more than a thousand plant species. (435) 834-5322.

CEDAR BREAKS - Sitting at over 10,000 feet and looking down into a half-mile deep geologic amphitheater. Come wander among timeless bristlecone pines, stand in lush meadows of wildflowers, ponder crystal-clear night skies and experience the richness of our subalpine forest. Just four miles off Utah Highway 148, you'll find the Cedar Breaks National Monument parking lot.

CORAL PINK SAND DUNES - At an elevation of 6,000 feet and 12 paved miles off U.S. Highway 89 near Kanab, this park provides a fantastic setting for camping, hiking, OHV riding or just playing in the sand. A 265-acre conservation area prohibits motorized vehicles in order to protect the Coral Pink beetle (found nowhere else in the world) and its habitat. The mule deer, jackrabbit, kit fox, coyote, and many small rodents also make the park their home. (435) 648-2800.

DEAD HORSE POINT - Dead Horse Point State Park is perhaps Utah's most spectacular state park. Dead Horse Point is a promontory of stone surrounded by steep cliffs near Moab. The overlook at Dead Horse Point is 6,000 feet above sea level. Two-thousand feet below, the Colorado River winds its way from the continental divide in Colorado to the Gulf of California, a distance of 1,400 miles. (435) 259-2614.

DINOSAUR TRACKS - The St. George Dinosaur Discovery Site at Johnson Farm is home to exceptionally well-preserved dinosaur tracks, some displaying skin impressions. These tracks, along with hundreds of fossil fish, plants, rare dinosaur remains, invertebrates' traces, and important sedimentary structures, show evidence that this site was produced along the western edge of a large, Early Jurassic (age between 195-198 million years ago) freshwater lake. (435) 574-3466.

ENTERPRISE - There are two reservoirs in the Bull Valley Mountains 10 miles southwest of the town of Enterprise. The main one is Upper Enterprise Reservoir, about 250 acres with an average depth of about 50 feet, while Lower Enterprise Reservoir is 79 acres. Many come to the reservoir to camp, fish hike, and boat. The Honeycomb Campground is situated between both lakes and has 21 campsites and flush toilets. There is a boat ramp on Upper Enterprise Reservoir and several fishing areas around both reservoirs. Fishermen will find rainbow trout and smallmouth bass here. Fees are

FOUR CORNERS - The Four Corners is the only place in the U.S. where four states come together at one place: Arizona, New Mexico, Utah and Colorado. Here, a person can put each of their hands and feet in four states at the same time. The unique landmark is on Navajo Nation land and is open for visits from the public. West of U.S. Highway 160, 40 miles southwest of Cortez, Colo. (928) 871-6436.

GRAND CANYON - A World Heritage Site encompassing 1,218,375 acres on the Colorado Plateau in northwestern Arizona. The land is semi-arid and consists of raised plateaus and structural basins typical of the southwestern United States. (928) 638-7888.

GRAND STAIRCASE-ESCALANTE NATIONAL MONUMENT - Nearly 1.9 million acres of America's public lands and located between Bryce Canyon and Glen Canyon Recreational Areas. From its namesake Grand Staircase of cliffs and terraces across the rugged Kaiparowits Plateau to the beauty of the Escalante River Canyons, the Monument's size, resources, and isolated location provide amazing opportunities.

GUNLOCK - In scenic red rock country, 15 miles northwest of St. George, lies the 240-acre Gunlock State Park and Reservoir where year-round boating, water sports, and quality fishing for bass and catfish attract visitors. Facilities include boat launching ramp and pit privies. (435) 628-2255.

LAKE MEAD - Lake Mead National Recreation Area offers a wealth of things to do and places to go year-round. Its huge lakes cater to boaters, swimmers, sunbathers and fishermen, while its desert rewards

hikers, wildlife photographers, and roadside sightseers. It is also home to thousands of desert plants and animals adapted to survive in an extreme place where rain is scarce and temperatures soar. (702) 293-8990.

LAKE POWELL - In Glen Canyon National Recreation Area is one of the world's great places for houseboating! The 186-mile-long lake offers sandy beaches, cool blue water, and exceptional red-rock scenery. It is excellent for boating, skiing, kayaking, and fishing. Boat or hike to Rainbow Bridge, or explore any of its many canyons or sand dunes. (928) 608-6200.

PINE VALLEY - Pine Valley Reservoir is a beautiful place for fishermen to fish brook trout and rainbow trout. The reservoir is near the Pine Valley Recreation Complex, which has over 150 campsites with picnic and restroom facilities. This area is greener than most other parts of southwestern Utah with pine and pinion trees, and many come to enjoy camping and hiking. It is west of the town of Central. (435) 652-3100.

QUAIL LAKE - Quail Creek State Park provides excellent year-round camping, picnicking, boating, and trout and bass fishing in sunny southwest Utah. The park is three miles east of the Interstate 15 Hurricane exit on Utah State Route 9. Facilities include 23 campsites, modern restrooms, a fish cleaning station, and two covered group-use pavilions. (435) 879-2378.

SAND HOLLOW - Looking to fish? Swim? Ride your ATV in the sand? Do all that and more at Sand Hollow State Park, located between St. George and Hurricane. Bring your boat, a picnic, and some fishing gear for a fun day on the reservoir, or watch the kids swim while you relax on the beach. Load up your RV or tent and settle in for a nice campout, or ride your ATV in the dunes of Sand Mountain. (435) 680-0715.

SNOW CANYON - Named after early Utah leaders Lorenzo and Erastus Snow, Snow Canyon State Park begins just outside of Ivins and stretches northward. Spectacular scenery includes towering red and white sandstone cliffs, black lava formations, and even a waterfall that appears during heavy rain. Snow Canyon offers 16 miles of hiking trails, beautiful sand dunes, technical rock climbing sites, horseback riding, year-round camping, nature studies, and wildlife viewing. This park is a favorite for locals and visitors alike. (435) 428-2255

ZION - With breathtaking views, numerous hiking attractions of all difficulty levels and some of the most spectacular scenery on earth, Zion National Park and its surrounding areas attract thousands of visitors every year. This natural wonder is not only a mecca of recreational activity, but Zion and nearby Springdale host numerous cultural activities, as well. There's something for everyone in Zion – whether you're looking for a challenging hike or a fun excursion for the family. (435) 772-3256.






Clean Restrooms • Open 7 days Beer • Ice • Espresso • Propane Gift Shop with over 100,000 Items

Mention this ad for 20% off at the Trading Post

Junction of US 89 & HWY 9 • Tourist info: (435) 648-2030



Hot & Iced Coffee & Espresso Drinks


Soft Serve Ice Cream

Local Stone Souvenirs

Petrified Wood


On Hwy 89 between Zion & Bryce 385 W. State St. • Orderville, UT • 435-648-2747

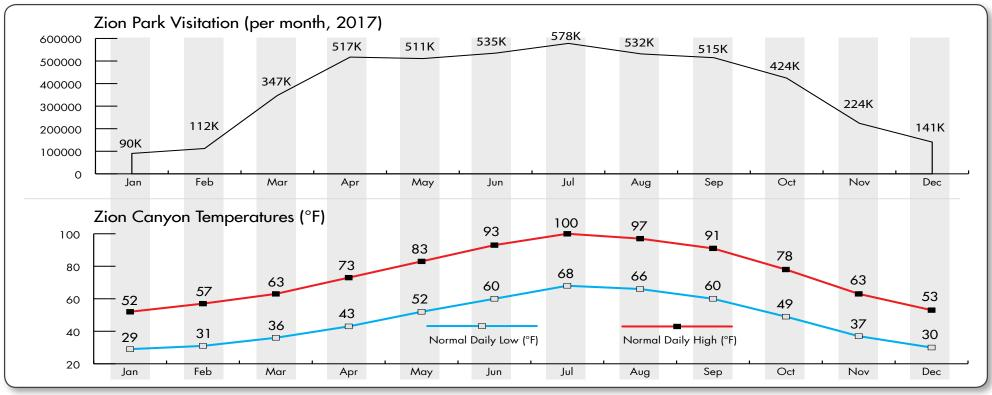
Best Western East Zion Thunderbird Lodge




Zion Park 12 miles (19km) • Bryce Canyon 60 miles (96km) • Grand Canyon 85 miles (136km)

Junction of Scenic Byways: US-89 & SR-9 East Zion Mt. Carmel Junction, Utah 1-888-848-6358













KANAB

Zion Area Events Features

ZION ROTARY PRESENTS 14TH ANNUAL AUCTION FOR EDUCATION

packages, gifts and more — all donated by local artists, galleries, businesses and supporting youth education — will be up for grabs at the Auction for Education, to be held on the front lawn at Springdale Elementary School. Proceeds will benefit



On Oct. 7 at 3 p.m., art, recreation local art, music, and education programs.

Preview items online springdaletown. com/296/rotary-clubof-zion-canyon. There will be free parking at Hampton Inn & Springhill Marriot. To donate contact: Patti Brumbaugh at (435) 627-9191.

STRUT YOUR MUTT RETURNS TO **BEST FRIENDS ANIMAL SANCTUARY**

Best Friends Animal Sanctuary in Kanab is one of 14 communities nationwide participating in Strut Your Mutt, which brings passionate people together to raise money to save the lives of homeless pets. On the day of the event, everyone's fundraising efforts are celebrated with a group dog walk followed by a family-friendly funfilled festival where four- and two-legged participants of all ages can take part in activities like doggie yoga, pet portraits, music, contests, and more.

Strut Your Mutt will be held in Kanab Sept. 15 at Best Friends Animal Sanctuary,

from 5 to 8 p.m. The fundraising goal is \$40,000. Registration starts at 5 p.m., the walk begins at 6 p.m., and the event ends at 8 p.m.

Kanab is both headquarters for Best Friends Animal Society's national operations and home to Best Friends Animal Sanctuary, the

nation's largest no-kill refuge for rescued companion animals. The sanctuary is in southern Utah's iconic red rock canyon country, creating a gorgeous backdrop for

"Best Friends Strut Your Mutt launched in 1996 in Salt Lake City, and that first year everything that could go wrong did, but we did not give up," said Julie Castle, CEO of Best Friends Animal Society. "Now Strut Your Mutt is a movement-wide benefit and a primary fundraising platform for hundreds of local rescue groups and shelters around the country. Some groups even raise their entire operating budgets off this one fundraiser. Best Friends produces the events and invites local organizations to

use it as a turnkey fundraiser."

For people interested in saving the lives of homeless pets that don't live in a city that hosts a live event, there is Strut Your Mutt Day Oct. 27, a virtual fundraiser that allows people to raise funds online for Best Friends Animal Society or a participating local animal welfare group in their area. Last year, more than 200 people raised more than \$100,000 for lifesaving programs, such as spay and neuter services, adoption events, and more. To get involved, start your own fundraising page, or donate to an existing team, please visit strutyourmutt.org.

> Every day America's shelters, more than 4,100 dogs and cats are killed simply because they don't have safe places to call home. But if we work together, we can reduce that number to zero. Best Friends Strut Your Mutt Kanab is an important community

event to help save animals' lives. Nationally, the fundraising goal is \$2.4 million. Each year, hundreds of partnering organizations participate in Strut Your Mutt to raise money needed to save lives in their own communities. Together in 2017, 300 Best Friends Network partners raised nearly \$2

Best Friends Animal Society is the only national animal welfare organization based in Utah. Best Friends is dedicated to making the United States no-kill by 2025 and is helping local animal rescue groups and shelters raise funds for their lifesaving work. Best Friends Animal Sanctuary is located at 5001 Angel Canyon Road in Kanab.

KANAB ANTICIPATES BUSY FALL WITH SEPTEMBER & OCTOBER EVENTS

Kanab is hosting several events ranging from Oktoberfest celebrations to races and more. Here's what area visitors and residents have to look forward to in September and October.

Strut Your Mutt, Sept. 15

Strut Your Mutt is a fun and friendly dog-walk fundraising event held by Best Friends Animal Society. This event happens across the country to help raise funds to save the lives of homeless pets. Join us in Kanab for the local Strut Your Mutt

walk at Best Friends Animal Sanctuary. For more information, visit support.bestfriends.org.

Glendale Heritage & Apple Festival, Sept. 21 and

Like a local festival with good food, lots of themed events and event

regional history! Wait 'til you taste the apple pies! Glendale Heritage & Apple Festival celebrates the small southern Utah town of Glendale and its intriguing history along with the best tasting apple pie in the county! Visit glendaletown.com.

Duck Creek Village Oktoberfest, **Sept. 22**

Visit Duck Creek Village, the cutest and coziest Alpine Village in all of southern Utah, for its annual Oktoberfest. It's the perfect time to visit beautiful Cedar Mountain to enjoy the fall leaves, live music, and German-inspired food and beverages. Don't forget to check out all the amazing hiking trails while you're in the area. For more information, visit duckcreekvillage.

Grand 2 Grand Ultra Marathon, Sept. 23-29

The first self-supported 170-mile

footrace in North America from the remote North Rim of the Grand Canyon to a finish on the summit of the Grand Staircase. This internationally renowned race is the crown of ultra racing. For more information, visit g2gultra.com.

Carmel Mountain Car Show, Sept. 28 and 29

Check out fancy classic cars and enjoy live entertainment, vendors, food, and kids' activities in Mt. Carmel. Don't miss out on the classic downtown cruise as the cars

> travel to Kanab and show off on the main drag! Call (435) 648-2188.

Grand Circle Trailfest, Oct. 4-6

A three-day trailrunning event in three national parks: Zion, Bryce Canyon, and Grand Canyon. Base camp for the event can be

found in Kanab at the city park where you can find vendors, crafts, live entertainment, yoga sessions, and much more! For more information, visit vacationraces.com/

Kanab Writers Conference, Oct. 11-13

This unique event offers amazing hiking in the area and plein air writing experience. The Kanab Writers Conference also has top-notch presenters, a boutique atmosphere, and affordability. For more information, visit kanabwritersconference.

Red Rocktoberfest, Oct. 20

Vendors and locals alike celebrate German food and activities. Live music, dancing, and art can be found throughout the town of Kanab. Don't miss out on this vibrant local arts community event! For more information, visit visitsouthernutah.

ZION CANYON MUSIC FESTIVAL

The 10th annual Zion Canyon Music Festival will take place at the O. C. Tanner Amphitheater Sept. 28 from 4 to 11 p.m. and Sept. 29 from 2 to 11 p.m.

The event features music, food, beer, wine, a kids' zone, arts, crafts, booths.

Performers include B.R. Lively, Cheyenne Skye,



Felix y Los Gatos, Grizzly Goat, Polyrhythmics, Josh Warburton, Tom Bennett, Escaping Pavement, Guitar Shorty, DJ Lex, and The Main Squeeze.

Tickets are available zioncanyonmusicfestival.com. Children ages 3 or younger enter for free.



BLACKSMITH ADVENTURES

You have seen it done on TV, your grand-dad used to do it, now it's your turn...come play with tire!

Experience a hands-on introduction to the age-old craft of blacksmithing. Forge lasting memories as you forge your own keepsake project. Great fun for families, small groups, couples and individuals.

Taste of Fire 6-7pm Flirt with Fire 7-9:30pm Daytime classes too! Space is limited, book now.

BLACKSMITHADVENTURES.COM 3 MILES SOUTH OF KANAB, UT ON HWY 89A




Moqui Cave is a museum of natural history showcasing Native American artifacts, dinosaur tracks, fossils, and one of the largest fluorescent mineral displays in the US. There is also a large gift shop.



5.5 miles North of Kanab, Utah on Hwy-89 435-644-8525





Zion Area Current Events Calendar

Multi-Day Events

To get your event in our Free Calendar of Events log on to suindependent.com/events_calendar/form.php Limit one free listing per day or date per organization.

YOUR FEATURED EVENT HERE! CALL (435) 656-1555.

REDSTONE THEATER HOSTS "ALWAYS ... PATSY CLINE" Sept. 7–8, 7 p.m. "Always ... Patsy

Cline" tells the true story of the legendary singer, played by Lyndsey Wulfenstein, through the eyes of her admiring and hilarious friend Louise Seger, played by Mariah Wheeler. The play features 30 of Cline's most popular musical selections accompanied by a six-piece band. redstonetheater.com. 29 W. Center St., Kanab.

SOUTHWEST ASTRONOMY FESTIVAL Sept. 7–9. 9 a.m. Open to everyone and held at various locations throughout Iron and Washington Counties. Free astronomy and dark skies events throughout the weekend. Join us for star parties, sun parties, night hikes, astrophotography workshops, and many other events. Cedar Breaks National Monument, 4730 South Utah Highway 148,

VIETNAM VETERANS: ART BEYOND COMBAT Sept. 7, 8, 10, 11, 12, 13, 14, 15, 17, 18, Three artists who served in the Vietnam War bring their individual perspectives about the war and the country itself to an exhibition on display at the Canyon Community Center.

126 Lion Blvd., Springdale

TOM WHEELER EXHIBIT Sept. 19–Oct. 5 The art of local Tom Wheeler will be on display at the Canyon Community Center in Springdale. 126 Lion Blvd.,

GLENDALE HERITAGE APPLE FESTIVAL Sept. 21-22, 6 p.m. Glendale Park, Glendale.

SPARK WOMEN'S LEADERSHIP RETREAT Sept. 27–30, 1 p.m. Personal development, outdoor activities, and community. Accommodation, meals, workshops, and credit towards activities included. Zion National Park, Utah 9, Springdale.

CARMEL MOUNTAIN CAR, MUSIC & ARTS FESTIVAL Sept. 28-29, 10 a.m. Live music, art, vendors, and more. Mount Carmel.

ZION CANYON MUSIC FESTIVAL Sept. 28-30, 4–11 p.m. and Sept. 29 2–11 p.m. Two days of music, food, beer, wine, kid zone, arts and crafts. \$10. Tanner Amphitheater, 350 W. Lion Blvd., Springdale.

BLACKSMITH ADVENTURES 6 p.m. Experience a hands-on introduction to the age-old craft of blacksmithing. Forge lasting memories as you forge your very own keepsake project. Great fun for families, small groups, couples and individuals. Taste of Fire 6-7 p.m., Flirt with Fire 7–9:30 p.m. blacksmithadventures.com. Blacksmith Adventures shop, 2540 S. Hwy 89A, Kanab.

BEST FRIENDS ANIMAL SANCTUARY TOUR

8 a.m.-5 p.m. Drive to the sanctuary and take a tour through the visitor center. Make reservations at (435) 644-2001 or visit bestfriends.org. Best Friends Animal Sanctuary, 5001 Angel Canyon Rd., Kanab.

COWBOY DINNER AND SKIT 9 a.m. Join the Chuckwagon Cookout at Little Hollywood Museum for the buffet when they have tours scheduled. Walk-ins are welcome. Most seatings include an episode of the "How the West Was Lost" cowboy skit. \$16 for lunch and \$20 for dinner. 297 W. Center St., Kanab.

MOVIES AT CRESCENT MOON MOVIE THEATER Wednesdays-Saturdays at 7:30 p.m. and Saturdays at 1 p.m. Ticket prices start at \$6. Call (435) 644-2350 or visit crescentmoonkanab.com. 150 S. 100 E., Kanab.

STAR PARTY A guided stargazing tour takes place in Dark Canyon Star Park every night. Learn something about the night sky and the universe. For reservations, text or call (435) 899-9092 or email kanabstars@gmail. com. N. Hwy. 89, Kanab.

Events by Day

TUESDAYS

OLD TIME FIDDLERS JAM SESSION 7 p.m. Free. Parry's Lodge Old Barn Theater 89 E. Center St. Kanab.

WELCOME WAGGIN 5 p.m. Join one of Best Friends' founders to learn more about the organization, hear heartwarming stories, and discover secrets about the sanctuary. Best Friends Animal Sanctuary, 5001 Angel Canyon Rd., Kanab.

FRIDAYS

PAINT YOUR PET PARTY 5-7 p.m. For just \$20 per person, you're provided with an 11x14 canvas, paints, brushes, and artist instruction. No prior painting experience is needed. Don't have a pet? Thumb through one of the many Best Friends' magazines to find an animal of your liking or email a web image to vistorcenter@bestfriends.org and they'll print it out for you. Email jennifernagle@hotmail.com to sign up. Best Friends Animal Sanctuary, 5001 Angel Canyon Rd., Kanab.

LIVE MUSIC AT PEEKABOO WOOD FIRED KITCHEN 8-10 p.m. Free. 233 W. Center St., Kanab. **SATURDAYS**

KANAB OUTDOOR MARKET 4 p.m. Local crafts, produce, live entertainment, and more. Comfort Suites, 150 W. Center St., Kanab


LIVE MUSIC AT ZION CANYON BREW PUB 6-9 p.m. Free. Zion Canyon Brew Pub, 95 Zion Park Blvd., Springdale.

Events by Date


Fri, Sept 7 SOUTHWEST ASTRONOMY FESTIVAL 9 a.m.

Pioneeer Creations Handmade Gifts Custom sewing, mending and alterations Fabric, Yarn, Thread, Notions, and other craft accessories **Custom Bags** Mon-Sat: 8am-6pm pioneercreations.com 55 N Main St. Fredonia, AZ (928) 643-7020


> Explore. Create. Inspire. Your Photos - Our Focus Small Professional Post Beaten Path Photography Photo Groups Processing Instruction Training




Lake Powell




White Pocket



Bryce Canyon



Zion



Grand Staircase



Grand Canyon

Book Your Photo Tour Today!!





Star parties, sun parties, night hikes, astrophotography workshops, and many other events. goo.gl/maps/1NLohnj2J8J2. Cedar Breaks National Monument, 4730 S. Utah Highway 148, Brian Head.

DULCE AT PEEKABOO KITCHEN 7:30 p.m. Free. Dulce is a husband and wife combo playing country, rock, bluegrass, and southern blues. Peekaboo Kitchen, 233 W Center St, Kanab.

SALT GULCH ALL-STARS AT JUNIPER RIDGE 8 p.m. 2631 US-89A, Fredonia.

Sat, Sept 8

RIVERHOUSE BAND AT ZION CANYON BREW PUB 4 p.m. Classic and southern rock with country blues. 95 Zion Park Blvd, Springdale.

BROOKE MACKINTOSH AT ZION CANYON BREW PUB 4 p.m. 95 Zion Park Blvd., Springdale.

STRUT YOUR MUTT 5 p.m. Beer garden, kids' zone, and fun activities with dogs including a gorgeous walk through Angel Canyon. Best Friends Animal Sanctuary, 5001 Angel Canyon Rd., Kanab.

Fri, Sept 21

ESCALANTE CANYON ART FESTIVAL Booths, art exhibits, classes, music, a film festival, food, and more.

TOM BENNETT AT PEEKABOO KITCHEN 7:30 p.m. Free. Tom Bennett sings country and is based out of SLC. 233 W. Center St., Kanab.

JON STONE AND BYRON OWENS AT JUNIPER RIDGE 8 p.m. Appalachian and bayou music. 2631 US-89A, Fredonia.

Sat, Sept 22

FREE ENTRANCE TO NATIONAL PARKS National Park Service sites that charge an entrance fee will offer free admission to everyone.

Z-ARTS LITERARY WORKSHOP 8 a.m. Featuring three accomplished authors and educators. \$60. zarts. org. (435) 772-3434 x 313 or zarts@springdaletown.com Canyon Community Center, 126 Lion Blvd.,

DUCK CREEK VILLAGE OKTOBERFEST 2018 Noon. German food, live music, games, and activities. Duck Creek Village Center, Duck Creek Village.

Wed, Sept 26

BOOK DISCUSSION GROUP 7 p.m. Washington County Library System, 126 Lion Blvd., Springdale.

DAVE TATE AT PEEKABOO KITCHEN 7:30 p.m. Free. Dave Tate's soulful style combines pure, powerful vocals with dynamic, rhythmic acoustic guitar and poetic lyricism to present a unique combination of strength and intimacy. Peekaboo Kitchen, 233 W. Center St., Kanab.

SUNDOG TRIO AT JUNIPER RIDGE 8 p.m. Folk/ rock. 2631 US-89A, Fredonia.

Sat, Sept 29

DAN LAVOIE AT ZION CANYON BREW PUB 4 p.m. 95 Zion Park Blvd., Springdale.

TOM WHEELER ARTIST RECEPTION 6 p.m. Z-Arts will host an artist reception for local Springdale artist Tom Wheeler Refreshments will be served and admission is free. Canyon Community Center, 126 Lion Blvd.,

JOSH WARBURTON AT PEEKABOO KITCHEN 7:30 p.m. Free. Josh Warburton covers folk, blues, and rock with unique vocals and acoustic guitar. Peekaboo Kitchen,

FAMILY FARM DANCE NIGHTS 8 p.m. Staheli Family Farm, 3400 S. Washington Fields Road, Washington. 233 W. Center St., Kanab.

Sat, Oct 6

AUCTION FOR EDUCATION 3 p.m. Silent auction at 3 p.m., live auction at 4. Activities include live music, performances by SUU students, face painting, arts and crafts activities. Bid on local pottery, paintings, photography, restaurant gift certificates, adventure packages to Yellowstone, Grand Canyon and golf outings. Proceeds go to the art and music program at Springdale Elementary and other educational programs. To donate: (435) 627-9191 or springdaletown.com. Hampton Inn & Springdale Marriott, 1127 Zion Park Blvd., Springdale.

JON STONE AT PEEKABOO KITCHEN 7:30 p.m. Free. Multi-instrumentalist Jon Stone from Louisiana play acoustic folk on violin, mandolin and other strings. 233 W. Center St., Kanab.

Fri, Oct 19

TOM BENNETT AT PEEKABOO KITCHEN 7:30 p.m. Free. Tom Bennett sings country and is based out of SLC. 233 W. Center St., Kanab.

Sat. Oct 20

RED ROCKTOBERFEST 4 p.m. Art, food, music, poetry, dancing, wagon rides, photography, games, activities, and more. Center Street, Kanab

Wed, Oct 24

BOOK DISCUSSION GROUP 7 p.m. 126 Lion Blvd., Springdale. Fri, Oct 26

JON STONE AT PEEKABOO KITCHEN 7:30 p.m. Free. Multi-instrumentalist Jon Stone from Louisiana plays acoustic folk on violin, mandolin and other strings. 233 W. Center St., Kanab. Sat, Oct 27

DUCK CREEK TRUNK OR TREAT AND HARVEST CELEBRATION 4 p.m. Village Halloween Trunk or Treat 4–5 p.m. Starts at the East End of the Village and Ends at True Value for Haunted Hayrides. Duck Creek Villiage.

Wed, Oct 31

HALLOWEEN SPOOKTACULAR 5 p.m. Food, entertainment, and games. 76 N. Main St., Kanab.

PAINT YOUR PET 5 p.m. Local artist and instructor Jennifer Andrews will walk you through painting over a copy of your pet's photo. \$20 per person includes an 9x12 canvas, paints, brushes, artist instruction, and light refreshments. No prior painting experience needed, all ages welcome. 5001 Angel Canyon Rd., Kanab.

Fri, Nov 2

KANAB TREASURE QUEST Nov. 2. Teams of 3-5 people will use a phone app to complete challenges and gain points for the chance to win over \$10,000 in cash and prizes. Kanab.

Zion Area Annual Events Calendar

Southern Utah's festival of learning, arts, and outdoor adventure

Balloons & Tunes Roundup

empetitors have two days to complete their film entries

Taking place over 3 days, pilots take flight each morning and bands compete for title of Battle of the Bands. Vendors throughout the weekend for one-of-a-kind crafts, food, and more **Little Hollywood Shootout** Features two competitive divisions appealing to a broad range of

March Followed by food, games and fun at the Bit and Spur. Day parade.

April Annual Earth Day Celebration Join the Springdale community in a day of education about our Enjoy food, art, solar-powered music and important environmental demonstration

April Kanab Earth Day Celebration Local groups present activites and special events throughout the community celebrating our Earth.

Join the students of Springdale Elementary in a celebration of April **Arbor Day** being a Tree City USA. Help to celebrate trees by planting your very own

April Symphony of the Canyons Symphony of the Canyons is sharing the joy of music with and visitors to our beautiful region of the United States.

May-Oct. Kanab Outdoor Market Nursery stock, baked goods, local artistry, jewelry, crafts and goods, free bounce house and balloons for the kids.

A beautiful course sanctioned by USA Track and Field along Hwy Kanab 10K 89 from Moqui Cave to the Kanab City Park.

Amazina Earthfest May **Jacob Hamblin Days Festival** June

March

A fun festival to celebrate the pioneer and Western heritage of June-Oct. DSU Summer Concert Series Enjoy a variety of live performances by bands, orchestras and

solo artists. Located at the O.C. Tanner Amphitheater, just outside of Zion National Park. Maynard Dixon Country Campout A 5-day gathering of artists and art lovers insterested in the

history of Western art and current Western painting. July Kanab 4th of July Celebration Celebrate the nation's Independence Day small-town style in the of Kanab, Utah! Parade, vendors, entertainment and festivities throughout the day into the evening.

Springdale 4th of July Celebration Celebrate Independence Day with the Springdale community. July with a parade followed by a barbecue, live music and activities for the whole family to enjoy Kick of

There will be vendor booths, a live band each night, activites and July **Duck Creek Days** crafts for kids, blood drive, a duck derby and of course the Chili Cook-Off.

24th of July Celebration Celebrate the state of Utah with a pioneer dinner. Get ready for July

July **Pioneer Day Celebration** Games, Dutch oven dinner at the park and a great costume

parade celebrating pioneer heritage Symphony at the Grand Canyon Symphony of the Canyons performs on the patio at the North RimAugust

Lodge. Bring a picnic dinner and listen as the sun sets over the Grand Canyon.

Offering many wonderful events for the whole family. Most of the **Kane County Fair** August events are free so dont miss out

Kanab's celebration of film, music, poetry, and Western heritage. Western Legends Round-up August September Big Water Dinosaur Festival Celebrating past and present dinosaur discoveries in the Grand Staircase Escalante National Monument

September Demolition Derby Cars, trucks and "figure 8s" with up to 18 cars demolition derby events for the entire family, including the Power Wheels Derby for kids and the wife-carrying contest!

September Carmel Mtn. Music and Art Festival and Car Show Check out fancy cars and enjoy live entertainment, vendors, food and kid-friendly activites.

September Glendale Heritage Apple Festival The Glendale Heritage Apple Festival was started to

celebrate Pioneer Heritage and the many talents that are in this small town.

September Duck Creek End of Summer Bash 6 p.m. to 9 p.m. at the Duck on In Saloon in Duck Creek Village. Come spend your Labor Day Weekend in Duck Creek enjoying live music.

September Zion Canyon Music Festival Enjoy the beautiful fall season in Zion as the canyon is filled with music. The Zion Canyon Music Festival features music, art and an exquisite backdrop.

Art, food, live music and poetry, dancing, wagon rides, **Red Rocktoberfest**

photography, games and activities for the kids, all on the main drag in Kanab. German food and activities Zion Rocktoberfest Celebrate the start of fall in Zion mixed with traditional Oktoberfest October aspects. The event will feature live rock and folk music and many other activities.

Nov.-Dec. Zion Joy to the World Enjoy a wonderland of events in a weekend celebrating winter. Be a part of a community tree lighting, craft fairs, musical events and the fourth annual Light Parade.

November Butch Cassidy 10K Run This 10K/5K scenic race brings together community, and not just

with running. Stay after for some Grafton fun v vhat is promised to be a party. Taking place in Kanab on Thanksgiving morning, bring the whole $% \left\{ 1,2,\ldots ,n\right\}$ November K-town Turkey Trot 5K

family for this early morning fun run/walk to make room for that delicious turkey dinner later in the day! November Plein Air Art Invitational Be a part of a week of lectures and demonstrations from some of

the finest plein air artists in the country. Enjoy painting sales, exhibits and workshops. November Christmas Light Parade and Festival An annual light parade on the Saturday after Thanksgiving.


Gourmet s'mores school held on Main Street followed by music, caroling, hot cocoa and a wishing lantern launch. November Zion Canyon Arts and Crafts Fair Visit Zion for the 26th annual arts and crafts fair put on by

Z-Arts. Spend the weekend touring the different vendors and craft booths.

Held at historic Pipe Springs National Monument, the Castle by **December** Windsor Castle by Night Night is an opportunity to enjoy a historic recreation of an 1860's early settlement by candlelight and music.

December Z-Arts Gala Dress up for a night of food, dancing, mingling and an art auction. This annual gala is hosted by Z-Arts and is open to the public.

SEE MORE ZION EVENTS AT ZIONGUIDE.COM



2631 N. Highway 89A • (928) 643-6094 JuniperRidgeRestaurant.com

Steaks • Pasta • Buffalo Seafood • Salads • Full Bar

Free Shuttle - Kanab/Fredonia area Call 435-689-2525



Mention this ad for 10% off your total.



Montezuma's Revenge

\$10,000 ana

Welcome to Kanab's first annual one-of-a-kind treasure hunt challenge! Teams of 3-5 people will use a phone app to complete challenges and gain points for the chance to win over \$10,000 in cash and prizes. You can pick and choose challenges that are appealing to your team, while gaining points to try and win the GRAND PRIZE of \$5,000 in CASH! You will be able to see your team ranking against other teams anytime throughout the hunt! The top three teams will go into a sudden death round to compete in Montezuma's Revenge for the Grand Prize! If you are not in the top three, that's ok! You will still have a chance to win with over \$5,000 in other cash and prize. REGISTER NOW!!

kanabtreasurequest.com • 435.644.3696
















Kanab Utah City Map











REALTY

ROXANNE LEONARD

435-229-6911

ROXANNE@KANABREALTY.NET KANABREALTY.NET



Please visit the Kane County Info Center located at $78\,\mathrm{S}$.100 E. (#14 on this map) for more info on:

• Local Hiking Trails

4 (1 mile)

(1 mile)

(2.5 miles)

(3.7 miles)

29 (6.5 miles)

- Jackson Flat Reservoir & Sherry Belle Trail
- Family History Center
- Heritage House
- Kanab Heritage Museum
- Kanab City Library

260 East 300 South • Kanab, Utah • 435-644-5877

Visit Honey's Marketplace on Facebook for the

latest deals and at www.honeysmarketplace.com


• Grand Staircase Escalante Visitor Center

| Restaurant (Listed Alphabetically) | AST ZION & KANAB'S Address Phone | Dri | RESTAURANTS FROM 2 nks/Vegan Hours line, (B)eer, (M)ixed Drinks, (E)spresso, (| | WI-FI |
|---|--|--|--|--|--|
| 🥨 Juniper Ridge Restaurant | . 2631 Hwy 89A, Fredonia (928) 64 | 3-6094W, I | 7 | Tues-Sat | Yes |
| Peekaboo Restaurant | . 233 W Center St, Kanab(435) 68 | 9-1959W, I | B, V8am-10pr B, M E, V7am-2pi | m & 5pm-9pm daily | Yes |
| Sego Restaurant | 190 N 300 W, Kanab (435) 64 | 4-5680W, I | B, M E, V | Tues-Sat | Yes |
| Services (Listed Alphabetically) O Audrey Lathim, Realtor | 7 West Center, Kanab | (435) 689-0998 | Red Rock Homes Security Finance of Kanab Shops (Listed Alphaberically) | 1875 South Hwy 89, Kanab 310 S 100 E #12, Kanab | (435) 644-3225 (435) 644-8904 |
| Services (Listed Alphabetically) | EMERGENCIES DIAL 911 | | Red Rock Homes Security Finance of Kanab | 1875 South Hwy 89, Kanab 310 S 100 E #12, Kanab | |
| Best Friends Animal Sanctuary Blacksmith Adventures The Canyons Collection Dreamland Safari Tours ERA Utah Properties GarKane Energy Kanab City | 5001 Angel Canyon Rd, Kanab 2450 South Hwy 89, Kanab 190 N 300 W, Kanab Serving the greater Kanab area 7 West Center, Kanab 1802 S Hwy 89A, Kanab 37 North 100 East, Kanab | (435) 644-2001 (575) 313-4650 (435) 644-8660 (435-644-5506 (435-644-2606 (435) 644-5026 (435) 644-2534 | 15 American Goods/Kanab Tour Co. 18 Glazier's Market 22 Honey's Marketplace 7 Little Hollywood 4 Moqui Cave 29 Pioneer Creations 10 Terry's Photo Shop | 176 S 100 E, Kanab 264 S 100 E, Kanab 260 E 300 S, Kanab 297 W Center St, Kanab 4581 US-89 55 North Main, Fredonia 19 W Center St, Kanab | (435) 644-5525 (435) 644-5029 (435) 644-587 (435) 644-533 (435) 644-8525 (928) 643-7020 (435) 689-0443 |
| Massage Kanab Realty Kane County Visitors Bureau | 67 West 200 South, Kanab 93 West Center, Kanab 78 S 100 E, Kanab | (435) 644-8492 (435) 229-6911 (435) 644-5033 | 1 The Rock Stop 2 White Mountain Trading Post Entertainment | 385 W State St, Orderville 10 W Hwy 9, Mt Carmel | (435) 648-274 (435) 648-203 |
| Tarie Coully Visitors Bureau Karen Heet (Adobe Realty) Maynard Dixon Museum | 323 South 100 East, Kanab 2200 State St, Mt Carmel | (435) 644-2232 (435) 648-2652 | Redstone Theater To get your business on this map and | 29 W Center St, Kanab directory please call Josh at 435-6 | (435) 644-233 6 32-1555 for detai l |



Car Wash

RV Supplies & Dump




\$8 carwash with Glazier's Market

purchase of \$50 or more



264 S. 100 E., Kanab, Utah (at the light 300 S. & 100 E.) • GlaziersMarket.com

You're in Maynard Dixon Country



Come & Visit Kanab!



RED ROCKTOBERFEST

SATURDAY OCTOBER 20, 2018

Red Rocktoberfest is an Arts Festival featuring art, food, music & poetry, dancing, wagon rides, photography, game & activities for the kids and merchate mile specials.

Red Rocktoberfest takes place along center street at various businesses.

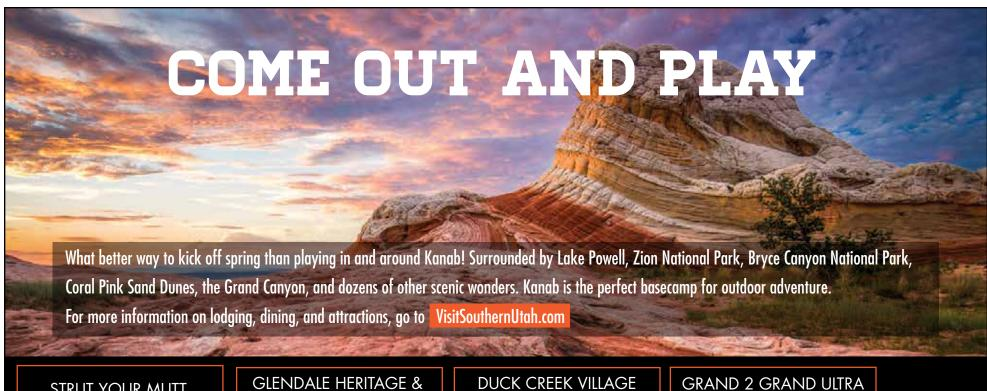
For info go to www.visitsouthernutah.com/



The Kanab Heritage House is a glimpse into the history of Kanab and it's people. Free guided tours Monday-Saturday.

Historic demostrations and events are scheduled throughout the year.

Please visit kanabheritagehouse.com for a complete list of hours and events. 115 S Main St., Kanab, UT



STRUT YOUR MUTT September 15 support.bestfriends.org

CARMEL MOUNTAIN CAR SHOW September 28-29 (435) 648-2188 GLENDALE HERITAGE &
APPLE FESTIVAL
September 21-22
www.glendaletown.com

GRAND CIRCLE TRAILFEST
October 4-6
vacationraces.com/trailfest

OKTOBERFEST
September 22
duckcreekvillage.com

RED ROCKTOBERFEST October 20 Food, Fun, & Live Music! GRAND 2 GRAND ULTRA MARATHON September 23-29 g2gultra.com

KANAB WRITER'S CONFERENCE October 11-13 kanabwritersconference.com

